Agenda Item 5

PLANNING APPLICATIONS COMMITTEE

23 NOVEMBER 2023

CASE OFFICER REPORT

APPLICATION NO.	DATE VALID
23/P2170	02/08/2023
Site Address:	Burlington Gate 42 Rothesay Avenue Wimbledon Chase SW20 8JU
Ward:	Merton Park
Proposal:	CONVERSION OF ROOFSPACE OF SOUTH BLOCK, WITH AN INCREASE IN HEIGHT OF THE RIDGELINE BY 2.3M, TO PROVIDE 3 X SELF-CONTAINED FLATS (2 x 2B & 1 X 1B) WITH ASSOCIATED WORKS, INCLUDING THE FORMATION OF A NEW ROOF TERRACE, CYCLE STORE AND LANDSCAPING.
Drawing Nos:	See condition 2
Contact Officer:	Tim Lipscomb (020 8545 3496)

RECOMMENDATION

Grant Permission Subject to Section 106 Obligation or any other enabling agreement

CHECKLIST INFORMATION

Is a screening opinion required	No
Is an Environmental Statement required	No
Press notice	No
Site notice	Yes
Design Review Panel consulted	No
Number of neighbours consulted	75
External consultations	No
Internal consultations	Yes
Controlled Parking Zone	Yes (MP2)
Conservation Area	No
Listed Building	No

Public Transport Accessibility Rating

Tree Protection Orders No

1. INTRODUCTION

1.1.1 This application is being brought to the Planning Applications Committee for determination due to scale and nature of the development and number of objections received.

3

2. SITE AND SURROUNDINGS

- 2.1.1 The application site comprises a gated residential development located at the end of Rothesay Avenue, which provides the entrance to Wimbledon Chase Train Station. The site adjoins the train line to the west, with residential dwellings to the east and south. The site has an area of 0.19ha.
- 2.1.2 The existing development comprises 34 one and two bedroom flats within two separate blocks. The northern block consists of a three storey building containing 10 flats. While the larger southern block (the subject of this application) is built over four storeys, incorporating 24 flats. There is a ground level car park between the two buildings, providing 23 parking spaces. There is also a basement level car park beneath the larger of the two blocks, providing a further 15 spaces (38 spaces in total). The site was previously industrial land, which had been converted in the 1990's through extensions and refurbishment. The southern block, the subject of this application has an eaves height of 11.4m and a height to the ridge of 13.8m (with a rooftop conservatory extending above this, to a height of 15.6m).
- 2.1.3 The larger block of flats accommodates a shared terrace at the 4th floor as a communal amenity space for the residents (146sqm), along with a rooftop conservatory which provides a covered access to the roof and a useable floor area of approximately 8.5sqm. There is also a space to the northeast of the building, adjacent to the rear of properties on Sandringham Avenue, of approximately 75sqm, this is currently not used for communal amenity. The residents from the smaller block of flats share a rear garden at ground level to the rear of the building.
- 2.1.4 The site is not located within a conservation area, nor is it within the setting of a listed building. The site benefits from a PTAL rating of 3 and is within a Controlled Parking Zone. The site is within Flood Zone 1 (low risk).
- 2.1.5 The site is subject to the following planning constraints:
 - Flood Zone 1
 - PTAL 3
 - Controlled Parking Zone MP2
 - Adjacent to green corridor (railway embankment)
 - Adjacent to Site of Importance for Nature Conservation (railway embankment)

3. CURRENT PROPOSAL

- 3.1.1 The proposal is for a rooftop extension to provide three flats, each with at least one balcony/roof terrace. The roof extension would effectively extend the existing mono-pitch roof to allow for new accommodation within the roofspace. The proposed rooftop extension would maintain the existing eaves line with the roof above enlarged and increased in height by approximately 2.3m (up to a ridge height of 16.1m from an existing height of 13.8m). The angle of the roof pitch would rise from 35 degrees to approximately 47 degrees.
- 3.1.2 The proposed flats would be served by dormer features inserted into the enlarged roofscape. The proposed roof tiles would match the existing.
- 3.1.3 Each of the three proposed units would be dual aspect but no windows would be positioned in the northeast facing elevation (towards properties on Sandringham Avenue).
- 3.1.4 The roof addition would reduce the size of the existing communal roof terrace, with a resultant space of 120sqm but with an enhanced offering of planting and seating approximately 21 potted plants of varying maturity up to 2m in height along with five heavy duty benches. An existing strip of land to the northeast of the building would be re-landscaped to provide an additional external amenity space of approximately 91.5sqm, with a covered pergola, although this space exists currently, it is not landscaped to form useable amenity space or used as amenity space.
- 3.1.5 A new landscaped strip to the perimeter fence to the frontage with Rothesay Avenue is proposed.
- 3.1.6 Bike and bin enclosures (6 cycle parking spaces) would be provided adjacent to the smaller block of flats on site. Servicing would be carried out in the same way as for the existing flatted units on site.

Flat	No. beds	No. persons	Required GIA (sqm)	Proposed GIA (sqm)	External amenity (sqm)	Compliant
1	2	4	70	70	7	Yes
2	1	2	50	55	11	Yes
3	2	4	70	77	7	Yes

3.1.7 The proposal would provide the following accommodation:

- 3.1.8 The application follows previously refused application 21/P3292 (see paragraph 4.1.8 for refusal reasons). The key differences between the previous proposal and the current proposal are as follows:
 - The rooftop amenity space to the main building has been enlarged from 69sqm, in the refused application, to 120sqm, in the current application.
 - The current proposal includes a pergola to the ground floor external amenity space.
 - The balcony spaces are larger for each unit under the current proposal.
 - The ridge height of the previous proposal was 16.0m, the ridge height of the current scheme is 16.1m, with a marginally steeper roof pitch (47 as opposed

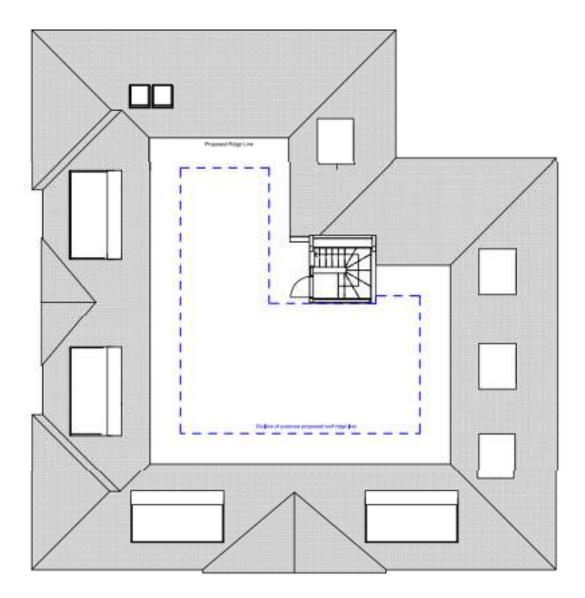
to 44 degrees).

- The current application is accompanied by a rooftop condition survey which sets out that the quality of the space is substandard and has fallen into a state of disrepair.
- The housing mix has changed the previous proposal was for 3 x 1b/2p units. The current proposal is for 1 x 1b/2p and 2 x 2b/4p units.

N.B. The Officer report for the previous application reported the area of land to the north of the building as having an area of 52sqm (as opposed to the 91.5sqm quoted above). This was as a result of removing the treed area from the calculation. For clarity, the size of this area has not changed and is not proposed to change in size – it is now measured including the trees along the boundary.

Below is a comparison of the roof plan of the refused application and the current application:

Roof plan (previously proposed rooftop terrace shown in blue):



PROPOSED ROOF PLAN 1:100

- 3.1.9 The application is accompanied by the following supporting documents:
 - Application Form
 - CIL Form
 - Daylight/Sunlight Assessment
 - Design and Access Statement
 - Energy Statement
 - Planning Statement
 - Rooftop Condition Survey
 - Sustainability Statement

4. PLANNING HISTORY

- 4.1.1 <u>WIM3202</u> WAREHOUSE. Granted 28/07/1937.
- 4.1.2 <u>WIM5621A</u> TEMPORARY OFFICES. Granted 25/11/1949.
- 4.1.3 <u>WIM6087</u> CIRCULAR SAW AND MANUFACTURE OF PACKING CASES. Granted 21/08/1951.
- 4.1.4 <u>91/P0778</u> Outline application in respect of redevelopment of site by erection of single-storey station building and part 2/part 3-storey building comprising 5 shops at ground floor and 5 self-contained 1 bedroom and 2 self- contained 2-bedroom flats on upper floors and provision of 15 car parking spaces at rear with access from Rothesay Avenue. Grant Permission (subject to conditions) 13-02-1992.
- 4.1.5 <u>91/P0587</u> OUTLINE PLANNING APPROVAL TO REDEVELOP EXISTING SITE FOR RESIDENTIAL PURPOSES. Granted 04/09/1991.
- 4.1.6 <u>92/P0023</u> REFURBISHMENT OF EXISTING 3 STOREY WAREHOUSE BUILDING TO PROVIDE 12 NO. 2-BED FLATS 7 NO. 1-BED FLATS AND 5 STUDIO UNITS; INCLUDING ERECTION OF A FOUR-STOREY BUILDING PROVIDING 7 NO. 2-BED FLATS AND 3 NO. 1-BED FLATS; TOGETHER WITH LANDSCAPING WORKS AND PROVISION OF RELATED CAR PARKING. Refused 25/03/1992. Allowed at appeal 09/09/1992.
- 4.1.7 <u>21/P0181</u> APPLICATION TO DETERMINE WHETHER PRIOR APPROVAL IS REQUIRED IN RESPECT OF THE PROPOSED ERECTION OF EXTENSIONS TO ROOFSPACE OF BLOCK 1 TO 24 TO PROVIDE 3 X SELF CONTAINED FLATS WITH ASSOCIATED WORKS. Prior Approval Refused 18/02/2021 for the following reasons:
 - The proposed development, by reason of the buildings original construction date falling before 1st July 1948, would fail to comply with Schedule 2, Part 20, Class A.1 (c) of The Town and Country Planning (General Permitted Development) (England) Order 2015 (as amended).
 - The proposed development, by reason of the additional storey floor to ceiling height exceeding that of the existing floor to ceiling heights of any other existing storeys, would fail to comply with Schedule 2, Part 20, Class A.1 (e)(ii) of The Town and Country Planning (General Permitted Development)

(England) Order 2015 (as amended).

- 3. The proposed development, by reason of the loss of significant external amenity provision, would result in a detrimental impact to enjoyment of the existing resident's amenity, contrary to DMD2 and DMD3 of the Adopted Sites and Policies Plan 2014. The proposal would therefore fail comply with Schedule 2, Part 20, Class A.2 (1)(g) of The Town and Country Planning (General Permitted Development) (England) Order 2015 (as amended).
- 4.1.8 21/P3292 CONVERSION OF ROOFSPACE OF SOUTH BLOCK, WITH AN INCREASE IN HEIGHT OF THE RIDGELINE BY 2.2M, TO PROVIDE 3 X SELF-CONTAINED FLATS (1B, 2P) WITH ASSOCIATED WORKS, INCLUDING THE FORMATION OF A NEW ROOF TERRACE, CYCLE STORE AND LANDSCAPING. Permission Refused 28/11/2022, for the following reason:
 - 1. The proposed rooftop extension would reduce the amount of communal external amenity space to existing occupiers of the site to the extent that it would result in a substantial adverse impact on the standard of accommodation for existing residents, contrary to Policies D3, D6 and S4 of the London Plan 2021, Policies CS13 and CS14 of the Core Planning Strategy 2011 and Policy DMD2 of the Sites and Policies Plan 2014.

5. <u>CONSULTATION</u>

5.1.1 The application has been advertised by site notice and letters of notification to the occupiers of neighbouring properties (75).

In response to the consultation, 20 letters of objection were received, raising objections on the following grounds:

Visual impact:

- Negative effect on the local conservation area
- An extra storey will make a very large difference to the overall look of the complex, it's already one of the highest buildings in the local area.
- Over-bearing, out-of-scale or out of character in terms of its appearance compared with existing developments in the area.

Impact on neighbouring amenity and amenity of existing residents:

- Loss of views and loss of outlook
- Overlooking to neighbouring properties
- Existing top floor would be subject to more noise as a result of occupants above.
- Concerns over drainage
- This is the third application and is adversely impacting mental health
- Disruption throughout construction process (noise, dust, disruption in the building due to access for materials etc). The application proposes that this will go on for 4 months but is this guaranteed? The scaffolding will also block the lighting from the windows in the summer months and cause it to be miserable. We won't be able to use the rooftop during the summer months either as it will be in construction so this will cause our mental wellbeing to deteriorate.

- Query whether occupants in the top floors would be rehoused throughout the construction process. Compensation for impact will be sought.
- Loss/reduction of amenity space for existing residents.
- What is being described as a pergola would be little more than a lean-to/bus shelter facing a fence. This is not an acceptable replacement for the existing large rooftop area which is much lighter, quieter and more private
- It seems highly impractical to have to build another floor on a building which is already inhabited, how will this be carried out? There isn't space for cranes or scaffolding around the building, is everything going to be carried up the main hallway? There are serious health and safety issues associated with that.
- Query whether roof terrace would be child-safe. Assertion that existing roof terrace has 6ft high walls. The lower walls with climbable furniture could be dangerous.
- Area to the immediate right of the entrance gates is paved and cannot be used for landscaping as shown.
- Balconies are directly above windows below, creating noise disturbance.
- Loss of natural light to stairwell.
- New residents should not be allowed to use the amenity space, it should be at the discretion of existing residents. New units should pay higher service charge.

Other matters:

- Objections previously raise still stand.
- Granting would set an unwanted precedent.
- Existing mature trees not shown on plans concern that they are intended to be removed.
- Reduction in value flats due to the reduction in amenity space.
- Leasing or selling flats below will be difficult, adversely impact on finances of owners.
- It is not clear apart from a financial benefit to the freeholder, what benefits there are to the leaseholders and current residents. There are no enhancements to the existing properties.
- Query Council Tax banding and service charge for the proposed properties.
- Query overheating mitigation measures. Passive cooling measures are needed.
- The company submitting the application is based in Guernsey and does not pay tax in the UK.
- Disagree with the rooftop condition survey which suggests the rooftop is unsafe, underused and run-down. I like using the roof space as it is, recognise the responsibility to maintain it as sitting with the leaseholders and I regularly use this space. I do not want this reduced in size and changed.
- Concerns that notification period has been curtailed by postal delays.

- No site notice erected.
- Concern that refuse arrangements are not sufficient.
- The suggestion that the rooftop amenity space is underused is not correct.
- Concern that service charge would go up.
- There is Japanese Knotweed on the site.
- Concern that asbestos may be discovered.
- Concerns over parking pressure impact.
- There should be a blanket ban on parking.
- It would be unreasonable to expect the current residents to give up visitor parking spaces for the three new flats. The provision of six new cycle spaces would not compensate for this loss.
- The landscaping plans for rooftop have not been detailed in the report and the developer has not approached residents about the development. Additionally, the only other outdoor space is on the ground and highly impractical as it does not get much sunlight and would create noise and affect the privacy of the residents on the ground floor.
- The proposal would not comply with the requirements of Schedule 2, Part 20, Class A.1 (c) of The Town and Country Planning (General Permitted Development) (England) Order 2015 (as amended).
- Concerns over the cumulative impact of this proposal along with the Wimbledon Chase station development.
- Impact on local infrastructure due to additional properties.
- The provision of three units would not add significantly to Merton's housing delivery.
- Concerns over fire safety arrangements.
- Plans do not include dimensions.
- Discrepancies between the stated measurements of the roof top amenity space and amenity space to the north of the building between the two applications.
- Query whether suitable ceiling heights have been achieved.
- Concerns regarding structural stability of the foundations and the ability of the building to accommodate an additional floor.
- The new flats would not represent 'affordable housing'.

Officer comments:

The material planning considerations relevant to this assessment are considered in the body of the report. Issues of impact on visual amenity, neighbouring amenity, the standard of accommodation and reduction in amenity space are factors to be considered in the assessment. However, in addition, the following response is provided:

• For clarity, Officers are not relying on the rooftop condition survey to add weight to the current proposal. The condition of the existing roof does not affect the acceptability of the proposed roof enlargement.

- In terms of safety of the roof terrace. Safety issues would be addressed under Building Regulations, which are required for these works.
- Issues relating to disturbance throughout the construction process cannot reasonably amount to a reason for refusal but safeguarding conditions are recommended to minimise any adverse impact.
- Some degree of disturbance caused by the construction process is inevitable. However, this cannot reasonably amount to a reason for refusal provided reasonable efforts are made to minimise and mitigate for the impact. Therefore, conditions for method of construction statements are sought which would detail how the impacts of the construction process are to be minimised. Any compensation sought by existing occupiers would be a private civil matter – in planning terms, provided the impact is minimised as far as possible there would be no reasonable grounds for objection.
- In terms of landscaping, this can be controlled by way of condition. The application form states that no trees are to be felled. The agent has revised the plans to clearly show that no trees would be removed (or planted).
- Any cladding of the top floor would be required to meet relevant Building regulation requirements (along with means of evacuation) and is not a matter that can be considered under this minor planning application (only major planning applications are required to provide a Fire Safety Statement).
- Issues of whether leaseholders have agreed to additional floors above is a private, civil matter and does not affect the planning assessment of the proposal. Planning permission does not convey an ultimate right to develop and if there are other legal obstacles the granting of planning permission may not necessarily override these legal obstacles.
- Issues relating to re-mortgaging, building insurance and service charges are not matters that can be considered under the planning assessment.
- The impact on property values is not a material planning consideration (however, Members are advised that the impact on visual and residential amenity are material considerations that can be taken into account).
- Issues of soundproofing would be addressed through the Building Regulations as opposed to at the planning stage.
- Concerns relating to displacement parking in neighbouring streets has been carefully considered but Officers conclude that it would not be reasonable to withhold planning permission on this basis, as the application would be subject to a restriction on the issuing of parking permits by way of s.106 which would meet the relevant policy requirements.
- As the proposal is for three additional units, all sustainability issues, including overheating and passive colling, would be addressed at the Building Regulations stage of development.
- In response to concerns that the notification period had been curtailed by postal delays, Officers have informally extended the time period for comments to be received, with the applicant's agreement.

5.2 <u>Internal Consultees:</u>

5.2.2 LBM Transport Planning

Proposal:

The proposal is to modify and extend upwards the existing roof by approx. 2.3m to create a new level of accommodation within the roof that includes 3 new apartments.

Site and surroundings

The application site comprises a gated residential development located at the end of Rothesay Avenue, which provides the entrance to Wimbledon Chase Train Station. The site adjoins the train line to the west, with residential dwellings to the east and south.

<u>PTAL</u>

The site is within PTAL 3, which is considered to be a moderate rating. A moderate PTAL rating suggests that it is possible to plan regular journeys such as daily work trips or trips to and from school using public transport.

Controlled Parking Zones

The site falls within Controlled Parking Zone 5F which prevents parking for non-permit holders between 08:30 and 18:30 Monday to Friday.

Access:

The proposed scheme will retain the existing access off Rothesay Avenue. The site is accessed into the main car park space located between the two residential buildings.

Car Parking

The proposal does not identify additional onsite parking. Permit free option would be acceptable subject to the applicant enters into a Unilateral Undertaking which would restrict future occupiers of all units from obtaining an on-street residential parking permit to park in the surrounding controlled parking zones to be secured by via S106 legal agreement.

Cycle Parking

The proposal would require 2 cycle spaces per each 2 bed units and one cycle space to one bed unit (secure & undercover) in accordance with the 'London Plan' standards.

<u>Refuse</u>

A storage area for refuse has been indicated at ground floor level, which provides suitable access to residents and for the transportation of refuse for collection.

Recommendation:

Raise no objection subject to:

• Permit free option would be acceptable subject to the applicant enters into a Unilateral Undertaking which would restrict future occupiers of all units from obtaining an on-street residential parking permit to park in the surrounding controlled parking zones to be secured by via S106 legal agreement.

• Cycle Parking: 2 cycle spaces per each 2 bed units and one cycle space to one bed unit (secure & undercover).

5.2.3 LBM Highway Officer (11/08/2023)

Highways comments are H9, INF9 & INF12

6. POLICY CONTEXT

List of relevant planning policies

National Planning Policy Framework (2023)

- 2. Achieving sustainable development
- 4. Decision-making
- 5. Delivering a sufficient supply of homes
- 8. Promoting healthy and safe communities
- 9. Promoting sustainable transport
- 11. Making effective use of land
- 12. Achieving well-designed places
- 14. Meeting the challenge of climate change, flooding and coastal change
- 15. Conserving and enhancing the natural environment

London Plan (2021):

- D1 London's form, character and capacity for growth
- D2 Infrastructure requirements for sustainable densities
- D3 Optimising site capacity through the design-led approach
- D4 Delivering good design
- D5 Inclusive design
- D6 Housing quality and standards
- D7 Accessible housing
- D8 Public realm
- D11 Safety, security and resilience to emergency
- D12 Fire safety
- D13 Agent of Change
- D14 Noise
- H1 Increasing housing supply
- H10 Housing size mix
- G6 Biodiversity and access to nature
- G7 Trees and woodlands
- SI 1 Improving air quality
- SI 2 Minimising greenhouse gas emissions
- SI 3 Energy infrastructure
- SI 4 Managing heat risk
- SI 5 Water infrastructure
- SI 7 Reducing waste and supporting the circular economy
- SI 13 Sustainable drainage
- T1 Strategic approach to transport
- T2 Healthy Streets
- T3 Transport capacity, connectivity and safeguarding
- T4 Assessing and mitigating transport impacts
- T5 Cycling
- T6 Car parking
- T6.1 Residential parking

T7 Deliveries, servicing and construction

Merton Local Development Framework Core Strategy – 2011 (Core Strategy)

- CS 8 Housing choice
- CS 9 Housing provision
- CS 11 Infrastructure
- CS 13 Open space, leisure and nature conservation
- CS 14 Design
- CS 15 Climate change
- CS 17 Waste management
- CS 18 Transport
- CS 19 Public transport
- CS 20 Parking servicing and delivery

Merton Sites and Policies Plan – 2014 (SPP)

DM H2 Housing mix DM O2 Nature conservation, Trees, hedges and landscape features DM D1 Urban Design DM D2 Design considerations DM D3 Extensions and alterations to existing buildings DM EP2 Reducing and mitigating noise DM EP3 Allowable solutions DM EP4 Pollutants DM F2 Sustainable urban drainage systems (SuDS) and; Wastewater and Water Infrastructure DM T2 Transport impacts of development DM T3 Car parking and servicing standards DM T4 Transport infrastructure

Supplementary planning considerations

National Design Guide – October 2019 Draft Merton Local Plan Mayor's SPG - Housing 2016 Mayor's SPG – Sustainable Design and Construction 2014 Mayor's SPG – Character and Context 2014 LB Merton – Air quality action plan - 2018-2023. LB Merton - Draft Sustainable Drainage (SUDS) Design and Evaluation Supplementary Planning Document (SPD) 2018 Merton's Waste and Recycling Storage Requirements – A Guidance for Architects Merton's Small Sites Toolkit SPD 2021

7. PLANNING CONSIDERATIONS

- 7.1.1 The key issues in the assessment of this planning application are:
 - Principle of development
 - Housing mix
 - Design and impact upon the character and appearance of the area
 - Impact on neighbouring amenity

- Standard of accommodation
- Inclusive Design and Accessible Housing
- Transport, highway network, parking and sustainable travel
- Flooding and site drainage
- Sustainable design and construction
- Air quality
- Biodiversity
- Fire Safety
- Safety and Security considerations
- Response to issues raised in objection letters

7.2 Principle of development

7.2.2 Section 38(6) of the Planning and Compulsory Purchase Act 2004 states that when determining a planning application, regard is to be had to the development plan, and the determination shall be made in accordance with the development plan, unless material considerations indicate otherwise.

Residential

- 7.2.3 National Planning Policy Framework (NPPF) 2023 Paragraph 124, explains planning decisions should support development that makes efficient use of land, taking into account the identified need for different types of housing and other forms of development, and the availability of land suitable for accommodating it; the desirability of maintaining an area's prevailing character and setting, and the importance of securing well-designed, attractive and healthy places.
- 7.2.4 NPPF Paragraph 125, states that it is especially important that planning decisions avoid homes being built at low densities, and ensure that developments make optimal use of the potential of each site.
- 7.2.5 The National Planning Policy Framework requires Councils to identify a supply of specific 'deliverable' sites sufficient to provide five years' worth of housing with an additional buffer of 5% to provide choice and competition.
- 7.2.6 Policy H1 of the London Plan 2021 states that development plan policies should seek to identify new sources of land for residential development including intensification of housing provision through development at higher densities. Core Strategy policies CS8 & CS9 seek to encourage proposals for well-designed and conveniently located new housing that will create socially mixed and sustainable neighbourhoods through physical regeneration and effective use of space.
- 7.2.7 Policy H1 of the London Plan 2021 has set Merton a ten-year housing target of 9,180 new homes. The proposal would make a valuable contribution to meeting that target and providing much needed new housing.
- 7.2.8 The proposal to intensify residential use to this site is considered to respond positively to London Plan and Core Strategy planning policies to increase housing supply and optimising sites and the principle of development is considered to be acceptable subject to compliance with the relevant policies of the Development Plan.

Merton's five year land supply

7.2.9 Merton currently does not have a five-year supply of deliverable housing. It is therefore advised that Members should consider this position as a significant material consideration in the determination of planning applications proposing additional homes.

7.2.10 Where local planning authorities cannot demonstrate a five year supply of deliverable housing sites, relevant decisions should apply the presumption in favour of sustainable development. This means that for planning applications involving the provision of housing, it should be granted permission unless:

• the application of policies in the Framework that protect areas or assets of particular importance provides a clear reason for refusing the development proposed; or

• any adverse effect of doing so would significantly and demonstrably outweigh the benefits when assessed against the policies in the Framework taken as a whole

7.2.11 In real terms, if Merton continues to not meet its housing supply, then greater weight will need to be given to delivering more housing in the planning balance. Therefore, it is important that the Council seeks to deliver new housing now and make the most efficient use of sites to deliver new homes with appropriately designed buildings. The scheme is considered to make efficient use of the site with a good quality development that respects the character and appearance of the area without being harmful. The additional accommodation created on the site will make a valuable contribution towards Merton meeting its housing targets.

Small Sites

7.2.12 The application site has a site area of 0.19 hectares. The application site therefore falls under planning policy H2 (Small Sites) of the London Plan 2021. Following on from the housing targets set out above, small sites are expected to deliver 2,610 new homes over the 10 year period (2019/20 - 2028/29). Policy H2 sets out that for London to deliver more of the housing it needs, small sites (below 0.25 hectares in size) must make a substantially greater contribution to new supply across the city. Therefore, increasing the rate of housing delivery from small sites is a strategic priority. Achieving this objective will require positive and proactive planning by boroughs both in terms of planning decisions and plan-making.

Planning History

- 7.2.13 Officers note that permission was refused for a rooftop extension for three flats under application ref. 22/P3292. The key differences between that application and the current application are outlined above in the proposal section. The previous application was refused due to the reduction in external amenity space for existing residents, as a result in the reduction in size of the roof top terrace. Otherwise, the application was found to be acceptable. The previous decision is therefore a significant material planning consideration that must be taken into consideration. Given the relatively minor changes to the design and appearance of the building, between the two applications, Officers would therefore advise Members that the key consideration for discussion/assessment is whether the current proposal has overcome the previous reason for refusal. In Officers' view, all other aspects of the scheme (other than the provision of amenity space) are not considered to be materially different to the former scheme that the Planning Applications Committee considered to be acceptable.
- 7.2.14 Therefore, the key consideration in this assessment is whether the proposal has overcome the previous reason for refusal (and if any other issues arise as a result of the changes).

Conclusion on principle of development

7.2.15 The proposal is considered to respond positively to London Plan and Core Strategy planning policies to meet increased housing targets and optimising sites and the

principle of development is considered to be acceptable subject to compliance with the relevant policies of the Development Plan.

7.3 <u>Housing mix</u>

- 7.3.16 London Plan Policy H10 and associated planning guidance promotes housing choice and seeks a balance of unit sizes in new developments.
- 7.3.17 Policy DM H2 of the SPP aims to create socially mixed communities, catering for all sectors of the community by providing a choice of housing with respect to dwelling size and type in the borough. The policy sets out the following indicative borough level housing mix:

Number of bedrooms	Percentage of units
One	33%
Two	32%
Three +	35%

7.3.18 The London Plan advises that boroughs should not set prescriptive dwelling size mix requirement but that the housing mix should be informed by the local housing need.

"H10 (London plan Policy):

- 7.3.19 Schemes should generally consist of a range of unit sizes. To determine the appropriate mix of unit sizes in relation to the number of bedrooms for a scheme, applicants and decision-makers should have regard to:
 - robust local evidence of need where available or, where this is not available, the range of housing need and demand identified by the 2017 London Strategic Housing Market Assessment
 - the requirement to deliver mixed and inclusive neighbourhoods
 - the need to deliver a range of unit types at different price points across London
 - the mix of uses in the scheme
 - the range of tenures in the scheme
 - the nature and location of the site, with a higher proportion of one and two bed units generally more appropriate in locations which are closer to a town centre or station or with higher public transport access and connectivity
 - the aim to optimise housing potential on sites
 - the ability of new development to reduce pressure on conversion and subdivision of existing stock
 - the need for additional family housing and the role of one and two bed units in freeing up existing family housing.
- 7.3.20 Policy H10 of the London Plan sets out all the issues that applicants and boroughs should take into account when considering the mix of homes on a site.
- 7.3.21 The housing mix proposed is: 1 x 1b/2p (33.3%) and 2 x 2b/4p (66.6%).
- 7.3.22 The application does not accord with the indicative, borough wide mix set out in SPP Policy DM H2, in particular, in regards to the provision of family sized units. However, it

is noted that flatted accommodation is not always ideal for family occupation and given the proximity to public transport routes it is considered that a provision of smaller units would be acceptable. It is of note that the housing mix is more in line with Policy DM H2 than the previously refused scheme for which no reason for refusal was raised on housing mix.

7.4 Design and impact upon the character and appearance of the area

- 7.4.1 The NPPF, London Plan policies D3 and D4, Core Strategy policy CS 14 and SPP Policy DM D2 require well designed proposals which make a positive contribution to the public realm, are of the highest quality materials and design and which are appropriate in their context. Thus, development proposals must respect the appearance, materials, scale, bulk, proportions and character of their surroundings.
- 7.4.2 The proposal would increase the height, scale, bulk and massing of the building. However, the eaves height would remain the same as existing. The additional roof massing would have some limited impact in the streetscene but the additional bulk and massing is not considered to be harmful to the character of the area. The increase in roof pitch would not appear so conspicuous or out of keeping with the area to warrant a refusal of permission.
- 7.4.3 The very slight increase in height and roof pitch over and above the previous application is not considered to result in a materially greater impact in terms of visual amenity.
- 7.4.4 It is noted that the building is taller than the surrounding two-storey housing and is somewhat of an anomaly in the streetscene. The additional bulk to the roof would be noticeable from surrounding gardens and residential windows and on the approach along Rothesay Avenue. However, the replaced roof would appear proportionate in scale in relation to the existing building.
- 7.4.5 As with the previous proposal, Officers raise no objection in terms of the visual impact.
- 7.4.6 The proposal is considered to be acceptable in terms of the impact on the character and appearance of the area and would comply with Policies D3 and D4 of the London Plan, Policy CS14 of the Core Planning Strategy and Policies DMD2 and DMD3 of the Sites and Policies Plan 2014.

7.5 Impact on neighbouring amenity

7.5.1 Policy DM D2 seeks to ensure that development does not adversely impact on the amenity of nearby residential properties.

7.5.2 <u>Privacy and overlooking</u>

- 7.5.3 The proposal would involve windows at a higher level than exists currently. The main outlook is provided to the northwest and southwest elevations, which look towards the street and the existing car park. Three proposed bedroom windows would face towards the southeast. However, these would be dormer windows, set up the roofslope, which reduces the available angle of viewing. In addition, these windows would be set back further than the existing windows below and there would be no material increase in overlooking as a result of the proposed development.
- 7.5.4 The proposed flats would not result in material harm to the existing flats below by way of overlooking or loss of privacy as no direct views would be provided.
- 7.5.5 Loss of light, shadowing and visual intrusion
- 7.5.6 The proposal involved increasing the roof massing of the already substantial building. However, the eaves level would remain the same as existing and the majority of the

additional bulk and massing is focused towards the centre of the building.

- 7.5.7 There would be some marginal impact on outlook and daylight to all nearby residential properties but the increased ridge height would not be particularly intrusive and this impact is not considered to be materially harmful.
- 7.5.8 In terms of overshadowing, the properties to the south in Rothesay Avenue would not be overshadowed to any material extent. To the immediate east and northeast, the properties in Sandringham Avenue would lose some late afternoon sun but not to a significant extent. The existing flatted block to the north would experience a very minor impact on sunlight but due to the separation distances this would not be materially harmful.
- 7.5.9 The applicant has submitted a daylight and sunlight assessment, which has been revised, as the existing plans had been revised. The assessment concludes that the effects upon adjoining properties daylight/sunlight is de minimis and would not be discernible to the human eye and accords with the relevant guidance. Officers concur with this conclusion and consider that the impacts in terms of daylight and sunlight, would not be materially harmful to neighbouring amenity.
- 7.5.10 As with the previous proposal, Officers raise no objection in terms of the impact on neighbouring amenity. The proposal is considered to be acceptable in terms of the impact on neighbouring amenity, in accordance with Policy DM D2 of the Sites and Policies Plan 2014.

7.6 <u>Standard of accommodation</u>

7.6.1 Planning Policy D6 (Housing quality and standards) of the London Plan 2021 states that housing development should be of high quality design and provide adequately-sized rooms with comfortable and functional layouts which are fit for purpose and meet the needs of Londoners without differentiating between tenures. The design of development should provide sufficient daylight and sunlight for future occupiers, have adequate and easily accessible storage space and maximise the provision of dual aspect dwellings (normally avoiding the provision of single aspect dwellings). All units must be designed to meet or exceed the minimum Gross Internal Area (GIA) standards as set out in Planning Policy D6 (Housing quality and standards).

Internal Layout

7.6.2 The detailed design of the proposed development must have regard to the requirements of the London Plan (2021) in terms of unit and room sizes and provision of external amenity space. All of the flats would meet or exceed internal space standards (GIA) and would have adequately sized rooms and convenient and efficient room layouts, which are functional and fit for purpose. Good outlook as well as adequate daylight / sunlight would be received into habitable rooms. All units would be dual aspect which promotes outlook choice and natural ventilation. All units would also meet the minimum 2.5m headroom required under the London Plan. The proposed flats are therefore considered to offer good quality accommodation for future occupants.

Amenity Space (private)

7.6.3 Each of the proposed three new flats would have access to at least one private balcony which is partly recessed/inset into the slope of the new roof form (unit 2 would have 2 private balconies, one from the living area and other spanning across the living area and bedroom). The balconies would have a depth of at least 1.5m (Units 1 and 3 would have a 2.0m deep balcony, Unit 1 would have a 1.5m deep balcony). The balconies would have an area of 11sqm (for the 1 bedroom unit) and 7sqm (for the 2

bedroom units) which would comply with London Plan standards (5sqm for a 1-2 person unit, with an additional 1sqm for each additional occupant – so a minimum of 7sqm for the 2b/4p units). Members should note that the proposal is an improvement compared to the scheme refused by Members in terms of private amenity space as the private balconies under the previous scheme were below London Plan standards, in that they did not meet the minimum depth of 1.5m.

7.6.4 As set out in the report above, two of the proposed units would provide in excess of the minimum internal space standards. The London Housing SPG sets out that:

"In exceptional circumstances, where site constraints make it impossible to provide private open space for all dwellings, a proportion of dwellings may instead be provided with additional internal living space equivalent to the area of the private open space requirement. This area must be added to the minimum GIA."

The principle of providing additional internal floor area in lieu of private external amenity space has some policy support. Under the current scheme each unit provides external private amenity space in line with London Plan guidance (whereas the private balconies under the previous scheme were below London Plan standards). In any event, the proposal over provides in terms of internal floor area for Units 2 and 3, therefore adding to the overall good standard of accommodation proposed.

Amenity Space (communal)

- 7.6.5 It must be noted that the London Plan does not explicitly set out minimum standards for communal amenity space. There is currently approximately 146sqm of amenity space in the form of the existing roof terrace. The proposal before Members would reduce the roof top amenity space from 146sqm to 120sqm, a reduction of 26sqm. In comparison to the scheme refused by the committee, the roof top amenity area has been increased from 69sqm to 120sqm (a 51sqm increase). The applicant has also identified an area of 91.5sqm to the side of the existing building, which currently acts as an informal visual buffer between the building and residential dwellings in Sandringham Avenue. Officers note that this area is not currently landscaped as an amenity area, is shaded throughout much of the day and is not therefore considered to have high amenity value. However, the proposal would include an upgrade of the landscaping with a pergola added to make it more attractive for use as amenity space should existing/proposed residents want to use the space.
- 7.6.6 If this new amenity area to the side of the building were included in the existing amenity space there would be a total of 237.5sqm existing amenity space. The proposal seeks to reduce this to a total of 211.5sqm (a reduction of only 16 sqm overall). There are 24 flats in the existing building, which would equate to approximately 10sqm of communal amenity space per unit (including the area to the side of the building, which is present but not currently used as amenity space). In the proposed scenario, there would be 27 flats in the building, which would equate to 7.8sqm per unit (this is an increase over the average of 4.5sqm per unit under the previous application).

Play Space

7.6.7 The London Plan includes space standards for children's play space – the existing building theoretically requires a minimum of 28sqm of play space. The proposed layout (including 27 flats) would yield a requirement for 32sqm of play space. As the scheme provides in excess of this figure, a refusal based on reduction of communal amenity space could not be reasonably be substantiated under policy grounds.

Conclusion (amenity space)

- 7.6.8 The agent has indicated that the roof top terrace is not well used by residents. Whereas some residents have indicated that this area is well used by existing residents. In addition, the agent sets out that the rooftop is in a poor condition and that the conservatory has insulation problems. These matters are noted, Officers have no definitive evidence regarding how well the space is used, however, this is not an overriding consideration. Officers need to consider the key issues as to whether the proposed arrangements would be acceptable against the relevant planning policies. Officers have considered and have had regard to comments/concerns received from neighbours, however there are no minimum planning policy requirement for communal amenity space, other than the provision of children play space outlined above (note proposal would meet play space requirements. Whilst existing residents may object to the reduction in amenity space, in planning terms, the provision of amenity space as proposed would not be objectionable.
- 7.6.9 The proposed units would provide internal floor areas in excess of that required by the space standards and would also provide for private amenity space for each unit, in addition to communal amenity space. Whilst there is an overall reduction in communal amenity space, subject to conditions to secure landscaping works, to include benches, planting etc, the quality of the communal amenity space would be improved and, overall, it is concluded that the impact on the living standards of existing flats, in terms of communal amenity space, would be acceptable.
- 7.6.10 The area to the side of the building, as put forward by the applicant, is not ideal as an amenity space as it is shaded. However, it would allow for some degree of access for existing and proposed residents should they wish to use the space.
- 7.6.11 On balance, it is considered that the proposal has overcome the previous reason for refusal and Officers conclude that the standard of accommodation, for all future occupants of the building, would be acceptable and the proposal would comply with Policy D6 of the London Plan 2021.

7.7 Inclusive Design and Accessible Housing

- 7.7.1 Policy D5 (Inclusive Design) of the London Plan 2021 states that development proposal should achieve the highest standards of accessible and inclusive design. Inclusive design creates spaces and places that can facilitate social integration, enabling people to lead more interconnected lives. Development proposals should help to create inclusive neighbourhoods that cumulatively form a network in which people can live and work in a safe, healthy, supportive and inclusive environment.
- 7.7.2 Planning Policy D7 (Accessible housing) of the London Plan 2021 seeks to provide suitable housing and genuine choice for London's diverse population, including disabled people, older people and families with young children, residential development must ensure that at least 10 per cent of dwellings meet Building Regulation requirement M4(3) 'wheelchair user dwellings' and all other dwellings meet Building Regulation requirement M4(2) 'accessible and adaptable dwellings.
- 7.7.3 The building has been designed to comply with M4 standards of the Building Regulations.
- 7.7.4 The proposed development would meet the relevant requirements of the London Plan in terms of inclusive design and accessible housing.

7.8 Transport, highway network, parking and sustainable travel

7.8.1 Planning Policy T1 (Strategic approach to transport) of the London Plan 2021 states that the delivery of the Mayor's strategic target of 80 per cent of all trips in London to be made by foot, cycle or public transport by 2041. All development should make the

most effective use of land, reflecting its connectivity and accessibility by existing and future public transport, walking and cycling routes, and ensure that any impacts on London's transport networks and supporting infrastructure are mitigated.

- 7.8.2 Planning Policy DM T2 (Transport impacts of development) of Merton's Sites and Policies Plans seeks to ensure that development is sustainable and has minimal impact on the existing transport infrastructure and local environment.
- 7.8.3 Core Strategy policy CS20 and SPP policy DM T3 require that developments do not adversely affect pedestrian or cycle movements, safety, the convenience of local residents, on street parking or traffic management.

Car Parking

- 7.8.4 Policy T6 of the London Plan states that car-free development should be the starting point for all development proposals in places that are (or are planned to be) well-connected by public transport. At a local level Policy CS20 requires developers to demonstrate that their development will not adversely affect on-street parking or traffic management. Policies DMT1-T3 seek to ensure that developments do not result in congestion, have a minimal impact on existing transport infrastructure and provide suitable levels of parking.
- 7.8.5 The proposed development would provide three new dwellings. The site is within a Controlled Parking Zone and therefore, in order to minimise the impact on the local highway network and to minimise impact on parking pressure, officers advise that the application should be subject to a s.106 agreement to preclude the issuing of parking permits to future occupiers.
- 7.8.6 The concerns raised by neighbours in relation to the increased use of visitor spaces is noted, however, this impact could not reasonably amount to a reason for refusal. Subject to legal agreement and conditions, as with the previous application, the proposed development is considered to be acceptable in term of transport and highway impacts.

Cycle Parking

- 7.8.7 Planning Policy T5 (Cycling) of the London Plan 2021 states that development proposals should help remove barriers to cycling and create a healthy environment in which people choose to cycle. Developments should provide cycle parking at least in accordance with the minimum standards set out in Table 10.2. In accordance with Table 10.2, residential dwellings should provide 1 space per studio/1 person 1 bedroom dwelling, 1.5 spaces per 2 person 1 bedroom dwelling and 2 spaces per all other dwellings. For developments with 5-40 dwellings, 2 additional short stay spaces are required.
- 7.8.8 The proposed development would provide 6 bicycle parking spaces, within an enclosure to be located near the existing block to the northern part of the site. This would meet with London Plan requirements for suitable levels of cycle parking in an accessible location.

Construction

7.8.9 As set out within the report above, existing residents have raised several concerns with the construction process. As set out in the Officer's response to representations, some degree of disturbance caused by the construction process is inevitable. However, this cannot reasonably amount to a reason for refusal provided reasonable efforts are made to minimise and mitigate for the impact. Therefore, conditions for method of construction statements are sought which would detail how the impacts of the construction process are to be minimised. Any compensation sought by existing occupiers would be a private civil matter – in planning terms, provided the impact is minimised as far as possible there would be no reasonable grounds for objection.

Refuse storage and collection

- 7.8.10 Policy D6 (Housing quality and standards) of the London Plan 2021 states that housing should be designed with adequate and easily accessible storage space that supports the separate collection of dry recyclables (for at least card, paper, mixed plastics, metals, glass) and food waste as well as residual waste.
- 7.8.11 Policy SI7 of the London Plan and policy CS 17 of the Core Strategy requires details of refuse storage and collection arrangements.
- 7.8.12 A storage area for refuse has been indicated at ground floor level, adjacent to the north flatted block, which would provide suitable access to residents and for the transportation of refuse for collection. It is considered this arrangement would be acceptable and a condition requiring its implementation and retention will be included to safeguard this.

7.9 Flooding and site drainage

- 7.9.13 London Plan policy SI 13, CS policy CS16 and SPP policies DM F1 and DM F2 seek to minimise the impact of flooding on residents and the environment and promote the use of sustainable drainage systems to reduce the overall amount of rainfall being discharged into the drainage system and reduce the borough's susceptibility to surface water flooding.
- 7.9.14 The Policy SI 13 of the London Plan (Sustainable drainage) sets out that development proposals should aim to achieve greenfield run-off rates and ensure that surface water run-off is managed as close to its source as possible. There should also be a preference for green over grey features.
- 7.9.15 The site is within Flood Zone 1 (low probability of flooding) and is not within a critical drainage area. However, notwithstanding that, the final scheme should include details of a Sustainable Urban Drainage System and demonstrate a sustainable approach to the management of surface water on site. This matter can be satisfactorily addressed by way of condition and officers raise no objection in this regard.

7.10 <u>Sustainable Design and Construction</u>

- 7.10.1 London Plan policies SI 2 to SI 5 and CS policy CS15 seek to ensure the highest standards of sustainability are achieved for developments which includes minimising carbon dioxide emissions, maximising recycling, sourcing materials with a low carbon footprint, ensuring urban greening and minimising the usage of resources such as water.
- 7.10.2 Subject to conditions to secure the necessary details, the proposal is considered to be acceptable in terms of sustainability and climate change considerations.

7.11 <u>Air Quality</u>

- 7.11.1 The whole of Merton is an Air Quality Management Area (AQMA).
- 7.11.2 Whilst the development is a minor application, as opposed to a major, it is important that the impact on air quality is minimised and therefore, officers recommend conditions relating to the construction process and air quality.
- 7.11.3 The proposed development would be air quality neutral in line with London Plan policies.
- 7.11.4 The proposal is considered to be acceptable in terms of air quality, subject to

conditions to minimise air pollution throughout the construction phase.

7.12 <u>Biodiversity</u>

- 7.12.1 Policy G6 of the London Plan sets out that development proposals should manage impacts on biodiversity and aim to secure net biodiversity gain.
- 7.12.2 The site is predominantly buildings and hardstanding, with areas of planting and soft landscaping.
- 7.12.3 The scheme does not include any ecological enhancement measures. However, this matter can be addressed by way of condition to secure a plan for the implementation of ecological enhancement measures, which may include specific planting, bird boxes, bat boxes etc.
- 7.12.4 Subject to a condition to ensure that biodiversity on the site would be improved and there would be an overall biodiversity net gain, the proposal would be acceptable in this regard.

7.13 Fire Safety

- 7.13.5 Planning Policy D12 (Fire safety) of the of the London Plan 2021 highlights that fire safety of developments should be considered from the outset. How a building will function in terms of fire, emergency evacuation, and the safety of all users should be considered at the earliest possible stage to ensure the most successful outcomes are achieved, creating developments that are safe and that Londoners can have confidence living in and using.
- 7.13.6 Major developments must be accompanied by a fire statement. However, minor applications would be assessed against the Building Regulations rather than at the planning application stage.

7.14 Safety and Security Considerations

- 7.14.7 Policy DMD2 sets out that all developments must provide layouts that are safe, secure and take account of crime prevention and are developed in accordance with Secured by Design principles.
- 7.14.8 The proposal introduces three new units at roof top level and would not have a significant impact in terms of safety and security considerations.

7.15 <u>Response to issues raised in objection letters</u>

- 7.15.9 The majority of uses raised by objectors are addressed in the body of this report and a number of issues relate to the original application scheme, rather than the amended scheme. However, in addition, the following comments are provided:
 - Issues relating to disturbance throughout the construction process cannot reasonably amount to a reason for refusal but safeguarding conditions are recommended to minimise any adverse impact.
 - In terms of landscaping, this can be controlled by way of condition.
 - Any cladding of the top floor or means of escape would be required to meet relevant Building regulation requirements (along with means of evacuation) and is not a matter that can be considered under this minor planning application (only major planning applications are required to provide a Fire Safety Statement).
 - Issues of whether leaseholders have agreed to additional floors above is a private, civil matter and does not affect the planning assessment of the

proposal. Planning permission does not convey an ultimate right to develop and if there are other legal obstacles the granting of planning permission may not necessarily overrule these legal obstacles.

- Issues relating to re-mortgaging, building insurance, service charges and Council Tax are not matters that can be considered under the planning assessment.
- Some degree of disturbance caused by the construction process is inevitable. However, this cannot reasonably amount to a reason for refusal provided reasonable efforts are made to minimise and mitigate for the impact. Therefore, conditions for method of construction statements are sought which would detail how the impacts of the construction process are to be minimised. Any compensation sought by existing occupiers would be a private civil matter – in planning terms, provided the impact is minimised as far as possible there would be no reasonable grounds for objection.
- The impact on property values is not a material planning consideration (however, Members are advised that the impact on visual and residential amenity are material considerations that can be taken into account).
- Issues of soundproofing would be addressed through the Building Regulations as opposed to at the planning stage.
- Concerns relating to displacement parking in neighbouring streets has been carefully considered but officers conclude that it would not be reasonable to withhold planning permission on this basis, as the application would be subject to a restriction on the issuing of parking permits by way of s.106 which would meet the relevant policy requirements.

8. ENVIRONMENTAL IMPACT ASSESSMENT

8.1 The application does not constitute Schedule 1 or Schedule 2 development. Accordingly, there are no requirements in terms of EIA submission.

9. LOCAL FINANCE CONSIDERATIONS

- 9.1.1 Section 70(2) of the Town and Country Planning Act 1990 (as amended) provides that a local planning authority must have regard to a local finance consideration as far as it is material. The weight to be attached to a local finance consideration remains a matter for the decision maker. The Mayor of London's CIL and Merton CIL are therefore material considerations.
- 9.1.2 On initial assessment this development is considered liable for the Mayoral and Merton CIL.

10. CONCLUSION

- 10.1.1 The proposal would provide three additional units, all with some degree of external amenity space, which would contribute to meeting the borough's overall housing need.
- 10.1.2 The form and appearance of the proposed addition is considered to complement the existing building and would not appear visually discordant in the streetscene despite the increased height.
- 10.1.3 The proposal, as a result of the increased height over the existing, would result in some limited impact on properties to the front and rear of the site. However, as

explained in this report, the impact is considered to be minimal and would not warrant a reason for refusal in this urban context.

10.1.4 In terms of communal external amenity space, the current proposal provides a greater degree of both communal external amenity space and private balcony space than the previously refused scheme. The landscaping and provision of benches to the rooftop amenity space would improve the quality of the external amenity space. In addition, the landscaping works and provision of pergola to the ground level amenity space would improve the useability of this area as amenity space, should residents want to make use of the space. The reduction in communal amenity space is not considered to amount to material planning harm for which a refusal of permission would be warranted. Subject to conditions and a legal agreement the recommendation is for approval.

11. <u>RECOMMENDATION</u>

- 11.1 **GRANT** planning permission subject to conditions and s106 agreement securing the following:
 - Restrict parking permits for all new units.
 - Cost to Council of all work in drafting S106 and monitoring the obligations.

And the following conditions:

1 <u>Commencement of development (Full Permission)</u> - The development to which this permission relates shall be commenced not later than the expiration of 3 years from the date of this permission.

Reason: To comply with Section 91 (as amended) of the Town & Country Planning Act 1990.

2 <u>Approved Plans</u> - The development hereby permitted shall be carried out in accordance with the following approved plans: P-Si-D-011 Rev K, P-00-D-013 Rev F P-R2-D-014 Rev F, P-04-D-015 Rev G, P-R-D-016 Rev K, E-E/N-D-017 Rev J, E-S/W-D-018 Rev G and X-AA-D-019/1 Rev G.

Reason: For the avoidance of doubt and in the interests of proper planning

3 <u>Materials to be Approved</u> - No development shall take place until details of particulars and samples of the materials to be used on all external faces of the development hereby permitted, including window frames and doors (notwithstanding any materials specified in the application form and/or the approved drawings), have been submitted to the Local Planning Authority for approval. No works which are the subject of this condition shall be carried out until the details are approved, and the development shall be carried out in full accordance with the approved details.

Reason: To ensure a satisfactory appearance of the development and to comply with the following Development Plan policies for Merton: policies D4 and D8 of the London Plan 2021, policy CS14 of Merton's Core Planning Strategy 2011 and policies DM D2 and D3 of Merton's Sites and Policies Plan 2014.

4 <u>Cycle Parking</u> - Details to be Submitted - No development shall commence until details of secure cycle parking facilities for the occupants of, and visitors to, the development have been submitted to and approved in writing by the Local Planning Authority. The approved facilities shall be fully implemented and made available for use prior to the first occupation of the development and thereafter retained for use at all times.

Reason: To ensure satisfactory facilities for cycle parking are provided and to comply with the following Development Plan policies for Merton: policy T5 of the London Plan 2021, policy CS18 of Merton's Core Planning Strategy 2011 and policy DM T1 of Merton's Sites and Policies Plan 2014.

5 <u>Working Method Statement & Demolition/Construction Logistics Plan</u> - Development shall not commence until a working method statement and demolition/construction logistics plan has been submitted to and approved in writing by the Local Planning Authority to accommodate:

(i) Hours of operation

- (ii) Parking of vehicles of site operatives and visitors;
- (ii) Loading and unloading of plant and materials;
- (iii) Storage of construction plant and materials;
- (iv) Wheel cleaning facilities
- (v) Control of dirt, dust, smell and other effluvia;
- (vi) Control of surface water run-off.

(vii) Measures to control the emission of noise and vibration during construction/demolition.

(viii)The erection and maintenance of any security hoarding including decorative displays.

(ix) A scheme for recycling/disposing of waste resulting from demolition and construction works

No development shall be carried out except in full accordance with the approved method statement.

Reason: To ensure the safety of pedestrians and vehicles and the amenities of the surrounding area and to comply with the following Development Plan policies for Merton: policies T4 and T7 of the London Plan 2021, policy CS20 of Merton's Core Planning Strategy 2011 and policy DM T2 of Merton's Sites and Policies Plan 2014.

6 Sustainable Drainage - No development approved by this permission shall be commenced until a detailed scheme for the provision of surface and foul water drainage has been implemented in accordance with details that have been submitted to and approved in writing by the local planning authority. The drainage scheme will dispose of surface water by means of a sustainable drainage system (SuDS) via infiltration or at an agreed runoff rate, in accordance with drainage hierarchy contained within the London Plan and the advice contained within the National SuDS Standards.

Reason: To ensure satisfactory means of surface water drainage, to reduce the risk of flooding and to comply with the following Development Plan policies for Merton: policy SI 13 of the London Plan 2021, policy CS16 of Merton's Core Planning Strategy 2011 and policy DM F2 of Merton's Sites and Policies Plan 2014.

7 <u>Landscaping</u> - No development shall take place until full details of landscaping to the proposed roof terrace and strip of land to the north of the main building, has been submitted to and approved in writing by the Local Planning Authority and these works shall be carried out as approved before the first occupation of the development hereby approved, unless otherwise agreed in writing by the Local Planning Authority. The details shall include on a plan, full details of the size, species, spacing, quantities and location of proposed plants, together with any hard surfacing, means of enclosure, structures (such as the proposed pergola and benches etc) and indications of all existing trees, hedges and any other features to be retained, and measures for their protection during the course of development.

Reason: To enhance the appearance of the development in the interest of the amenities of the area, to ensure the provision sustainable drainage surfaces and to comply with the following Development Plan policies for Merton: policies G7 and D8 of the London Plan 2021, policies CS13 and CS16 of Merton's Core Planning Strategy 2011 and policies DM D2, DM F2 and DM O2 of Merton's Sites and Policies Plan 2014.

8 <u>Sustainability (Water Consumption)</u> - No part of the development hereby approved shall be occupied until evidence has been submitted to, and approved in writing by, the Local Planning Authority confirming that the development has achieved internal water consumption rates of no greater than 105 litres per person per day.

Reason: To ensure that the development achieves a high standard of sustainability and makes efficient use of resources and to comply with the following Development Plan policies for Merton: Policy SI 2 and SI 3 of the London Plan 2021 and Policy CS15 of Merton's Core Planning Strategy 2011.

9 <u>Biodiversity Net Gain</u> - The development hereby approved shall not be occupied until a plan for ecological enhancements, to secure a biodiversity net gain, has been submitted to and approved in writing by the Local Planning Authority. The agreed enhancements shall be implemented prior to the first occupation of the development hereby permitted and maintained thereafter.

Reason: Having regard to the biodiversity value of the site.

10 <u>Refuse & Recycling (Implementation)</u> - The development hereby approved shall not be occupied until the refuse and recycling storage facilities shown on the approved plans have been fully implemented and made available for use. These facilities shall thereafter be retained for use at all times.

Reason: To ensure the provision of satisfactory facilities for the storage of refuse and recycling material and to comply with the following Development Plan policies for Merton: policies T4 and T7 of the London Plan 2021, policy CS17 of Merton's Core Planning Strategy 2011 and policy DM D2 of Merton's Sites and Policies Plan 2014.

11 <u>No Use of Flat Roof</u> - Access to the flat roof of the development hereby permitted (other than the areas clearly marked as roof terraces or balconies) shall be for maintenance or emergency purposes only, and the flat roof shall not be used as a roof garden, terrace, patio or similar amenity area.

Reason: To safeguard the amenities and privacy of the occupiers of adjoining properties and to comply with the following Development Plan policies for Merton: policies D3 and D4 of the London Plan 2021, policy CS14 of Merton's Core Planning Strategy 2011 and policies DM D2 and D3 of Merton's Sites and Policies Plan 2014.

12 <u>No External Lighting</u> - No external lighting shall be installed without the prior approval in writing of the Local Planning Authority.

Reason: To safeguard the amenities of the area and the occupiers of neighbouring properties and ensure compliance with the following Development Plan policies for Merton: policies DM D2 and DM EP4 of Merton's Sites and Policies Plan 2014.

13 <u>Noise levels</u>, (expressed as the equivalent continuous sound level) LAeq (10 minutes),

from any fixed external new plant/machinery shall not exceed LA90-10dB at the boundary with any residential property or noise sensitive premises.

Reason: To safeguard the amenities of the area and the occupiers of neighbouring properties and ensure compliance with the following Development Plan policies for Merton: policies D4 and D14 of the London Plan 2021 and policies DM D2, DM D3, DM EP2 and DM EP4 of Merton's Sites and Policies Plan 2014.

14 <u>Air Quality</u> - All Non-road Mobile Machinery (NRMM) used during the course of the development that is within the scope of the Greater London Authority 'Control of Dust and Emissions during Construction and Demolition' Supplementary Planning Guidance (SPG) dated July 2014, or any subsequent amendment or guidance, shall comply with the emission requirements therein.

Reason: To ensure the development does not raise local environment impacts and pollution and to manage and prevent further deterioration of existing low quality air across London in accordance with London Plan policies GG3 and SI1, and NPPF 181.

15 <u>Air Quality Neutral</u> - In the event that gas fired boilers are provided for the proposed development hereby approved, the individual boilers shall not exceed NOx emissions of more than 40 mg/kWh.

Reason: Having regard to air quality in the locality.

16 INFORMATIVE

This planning permission contains certain conditions precedent that state 'before development commences' or 'prior to commencement of any development' (or similar). As a result these must be discharged prior to ANY development activity taking place on site. Commencement of development without having complied with these conditions will make any development unauthorised and possibly subject to enforcement action such as a Stop Notice.

17 INFORMATIVE

The applicant is advised to check the requirements of the Party Wall Act 1996 relating to work on an existing wall shared with another property, building on the boundary with a neighbouring property, or excavating near a neighbouring building. Further information is available at the following link:

http://www.planningportal.gov.uk/buildingregulations/buildingpolicyandlegislation/curre nt legislation/partywallact

18 INFORMATIVE

It is the responsibility of the developer to make proper provision for drainage to ground, watercourses or a suitable sewer. In respect of surface water it is recommended that the applicant should ensure that storm flows are attenuated or regulated into the receiving public network through on or off-site storage. When it is proposed to connect to a combined public sewer, the site drainage should be separate and combined at the final manhole nearest the boundary. Connections are not permitted for the removal of ground water. Where the developer proposes to discharge to a public sewer, prior approval from Thames Water Developer Services will be required (contact no. 0845 850 2777).

19 INFORMATIVE

This permission creates one or more new units which will require a correct postal address. Please contact the Street Naming & Numbering Officer at the London Borough of Merton Street Naming and Numbering (Business Improvement Division) Corporate Services 7th Floor, Merton Civic Centre London Road Morden SM4 5DX Email: <u>street.naming@merton.gov.uk</u>

20 INFORMATIVE

In accordance with paragraph 38 of the NPPF, The London Borough of Merton (LBM) takes a positive and proactive approach to development proposals focused on solutions. LBM works with applicants/agents in a positive and proactive manner by:

i) Offering a pre-application advice and duty desk service.

ii) Where possible, suggesting solutions to secure a successful outcome.

iii) As appropriate, updating applicants/agents of any issues that may arise in the processing of their application.

In this instance:

i) The application was acceptable as submitted and no further assistance was required.

ii) The application was considered by the Planning Committee where the applicant/agent had the opportunity to speak to the committee and promote the application.

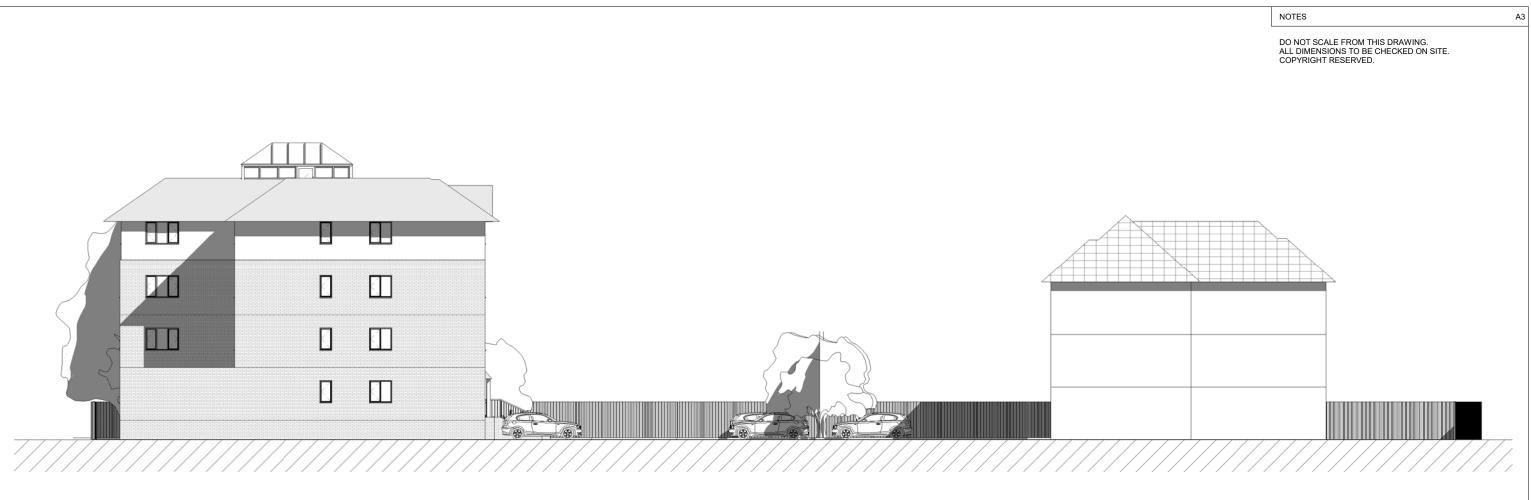
21 INFORMATIVE

The applicant should be aware that the site may provide a useful habitat for swifts. Swifts are currently in decline in the UK and in order to encourage and improve the conservation of swifts the applicant is advised to consider the installation of a swift nesting box/bricks on the site.

NORTHGATE SE GIS Print Template



This material has been reproduced from Ordnance Survey digital map data with the permission of the controller of Her Majesty's Stationery Office, © Crown Copyright.



EAST ELEVATION 1:200

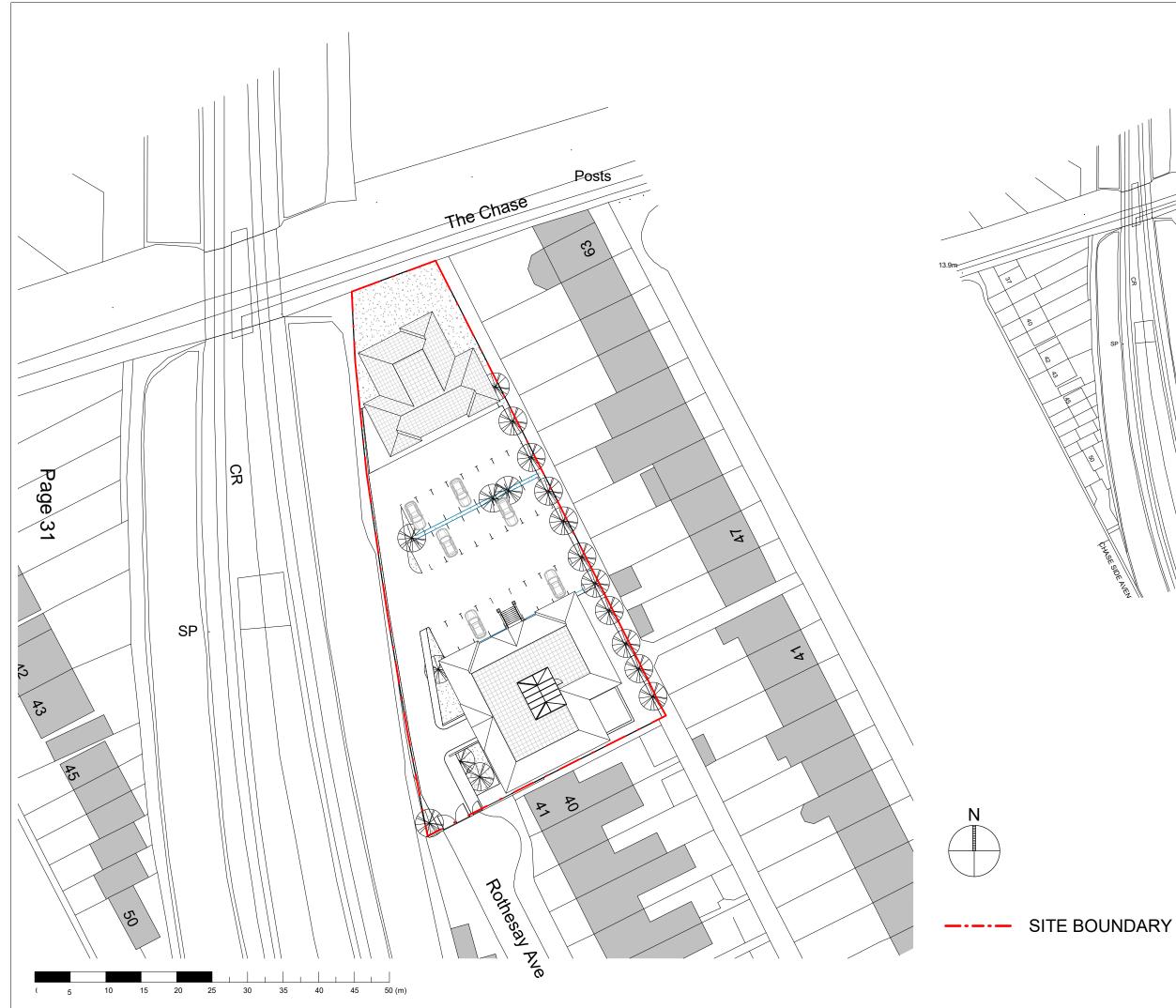


NORTH ELEVATION 1:200



A	DRAWI	NGS AMENDED TO SURVEY	AG	01.12.21
REV/ ISSUE	NOTE		DRN	DATE
SCALE	DATE		DRN	СНК
1:200@A3	31/03/202	0	SR	мн
PROJECT				
	-			
		ate, 42 Rothes SW20 8JU	ay	
Ave, Lo	ondon g East	•	ay	

JOB NO	DRAWING NO	REV
019036	E-E/N-B-005	А



		ROM THIS DRAWING. O BE CHECKED ON SITE. RVED		A3
-	A	DRAWINGS AMENDED TO SURVEY	AG	01.12.21
L	REV/ ISSUE	NOTE	DRN	DATE
Γ	SCALE	DATE	DRN	СНК
Γ	1:500@A3	31/03/2020	SR	мн
F	PROJECT			
	Burlingtor Ave, Lond	ı Gate, 42 Rothesa Ion SW20 8JU	ay	

P-Si-B-001

bubble

Existing Site Plan

DRAWING

JOB NO

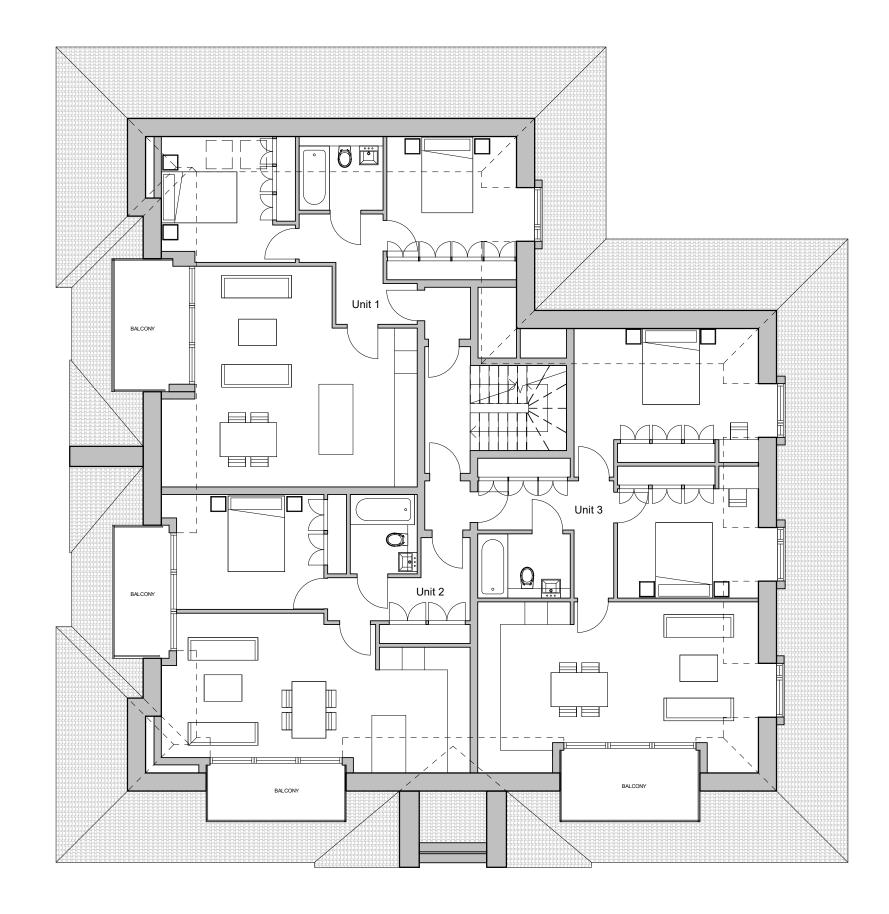
019036

STUDIO 205 THE BUSWORKS 39-41 NORTH ROAD LONDON N7 9DP

architects

WWW.BUBBLEARCHITECTS.CO.UK DRAWING NO REV

А



PROPOSED 4th FLOOR PLAN 1:100

8

9

7

6

2 3 4 5

____ 10 (m)

(

1

NOTES

DO NOT SCALE FROM THE DRAWING. ALL DIMENSION TO BE CHECKED ON SITE. COPYRIGHT RESERVED.



_

SITE BOUNDARY

	Area S	Schedule (GIA	A)	
Name	Area Type	Area	Min Area Req	Occupancy
Unit 1	Floor Area	70 m ²	70 m ²	2b4p
Floor Area		70 m ²	-	
Unit 1	Exterior Area	7 m ²		
Exterior Area	·	7 m²		·
Unit 2	Floor Area	55 m²	50 m²	1b2p
Floor Area		55 m²		
Unit 2	Exterior Area	6 m²		
Unit 2	Exterior Area	5 m²		
Exterior Area	·	11 m²		•
Unit 3	Floor Area	77 m²	70 m ²	2b4p
Floor Area		77 m²		
Unit 3	Exterior Area	7 m²		
Exterior Area		7 m²		

G	Revised Unit 1	AG	19.12.30
F	Revised schedule of accommodation	SR	27.10.22
E	Roof pitch and floor area increased	AG	25.10.22
D	Glazed Access to roof amenity	AG	17.12.21
С	Client's comments addressed	SR	13.12.21
В	Drawings amended to survey	AG	01.12.21
A	Full Planning Application	AG	29.07.21
REV/ISSUE	NOTE	DRN	DATE

SCALE	DATE	DRN	CHK
1:100@A3	31/03/2020	SR	мн
PROJECT			

Burlington Gate, 42 Rothesay Ave, London SW20 8JU

DRAWING Proposed 4th floor Plan

bubble architects

STUDIO 205 THE BUSWORKS 39-41 NORTH ROAD LONDON N7 9DP

WWW.BUBBLEARCHITECTS.CO.UK

JOB NO DRAWING NO REV 019036 P-04-D-015 G



(2 4 6 § 10 12 14 16 18 20 (m)



A2

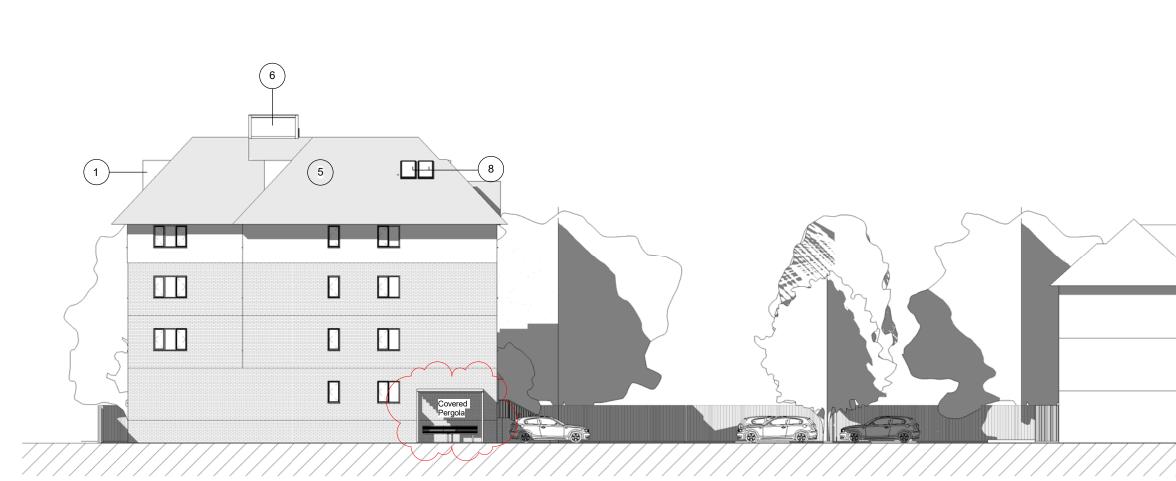


----- SITE BOUNDARY

		_	
F	Revised Unit 1	AG	19.12.30
E	Existing trees added	SR	07.04.22
D	Glazed Access to roof amenity		17.12.21
C	Client's comments addressed	SR	13.12.21
В	Drawings amended to survey	AG	01.12.21
А	Full Planning Application	AG	29.07.21
REV	NOTE	DRN	I DATE
	DATE	0.01	СНК
SCALE	DATE	DRN	
1:200@A2 PROJECT	31/03/2020	SR	MH
1:200@A2 PROJECT Burling		SR	MH
1:200@A2 PROJECT Burling Londo	31/03/2020 gton Gate, 42 Ro	sR	MH
1:200@A2 PROJECT Burling Londo DRAWING Propos roof	31/03/2020 gton Gate, 42 Ro n SW20 8JU sed Amenity Spa	sR thesay ce	/ Ave,
1:200@A2 PROJECT Burling Londo DRAWING Propos roof	31/03/2020 gton Gate, 42 Ro n SW20 8JU sed Amenity Spa	E BUSWOF	Ave, Ave,
1:200@A2 PROJECT Burling Londo DRAWING Propos roof	31/03/2020 gton Gate, 42 Ro n SW20 8JU sed Amenity Spa	E BUSWOF	/ Ave,



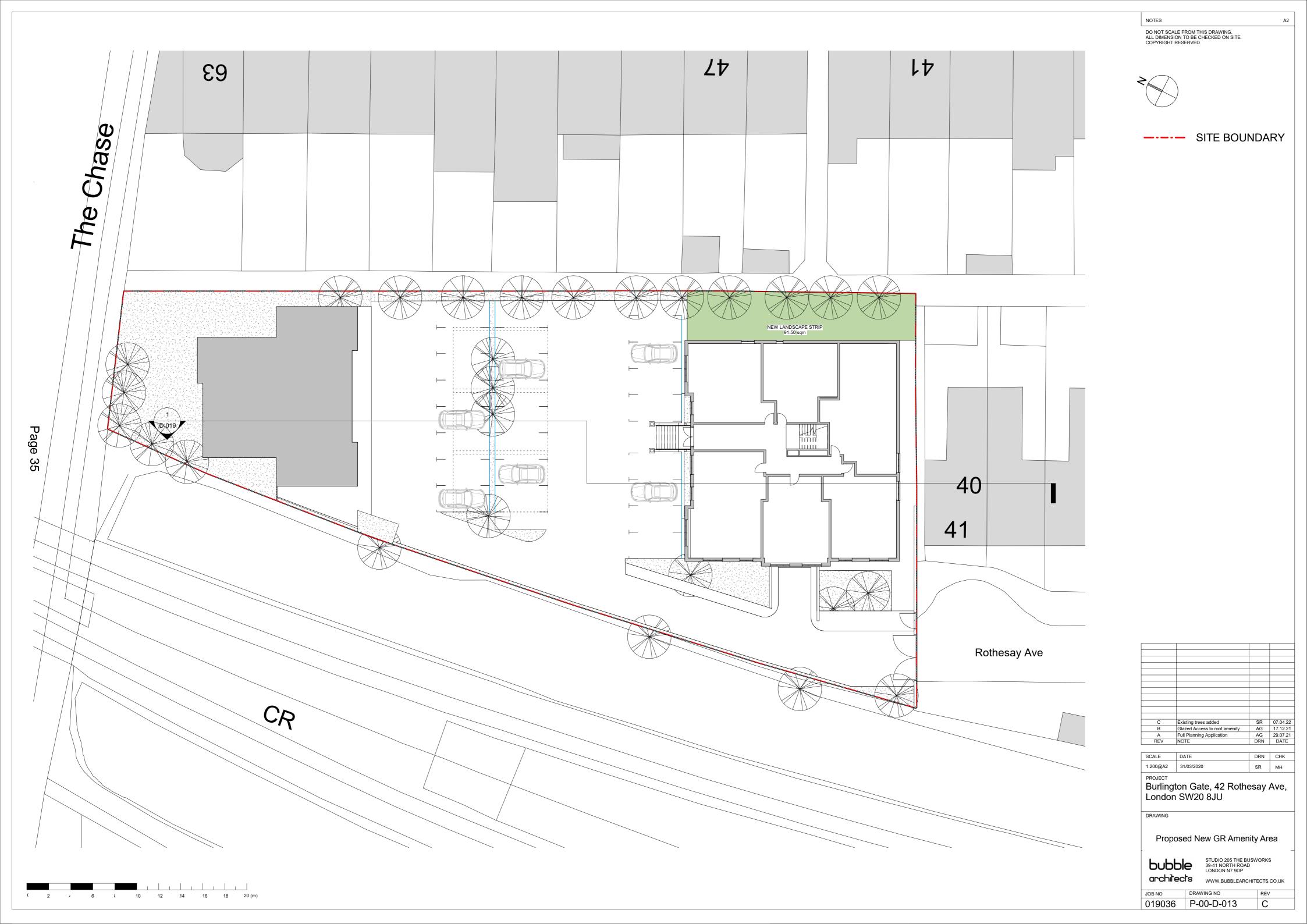
B

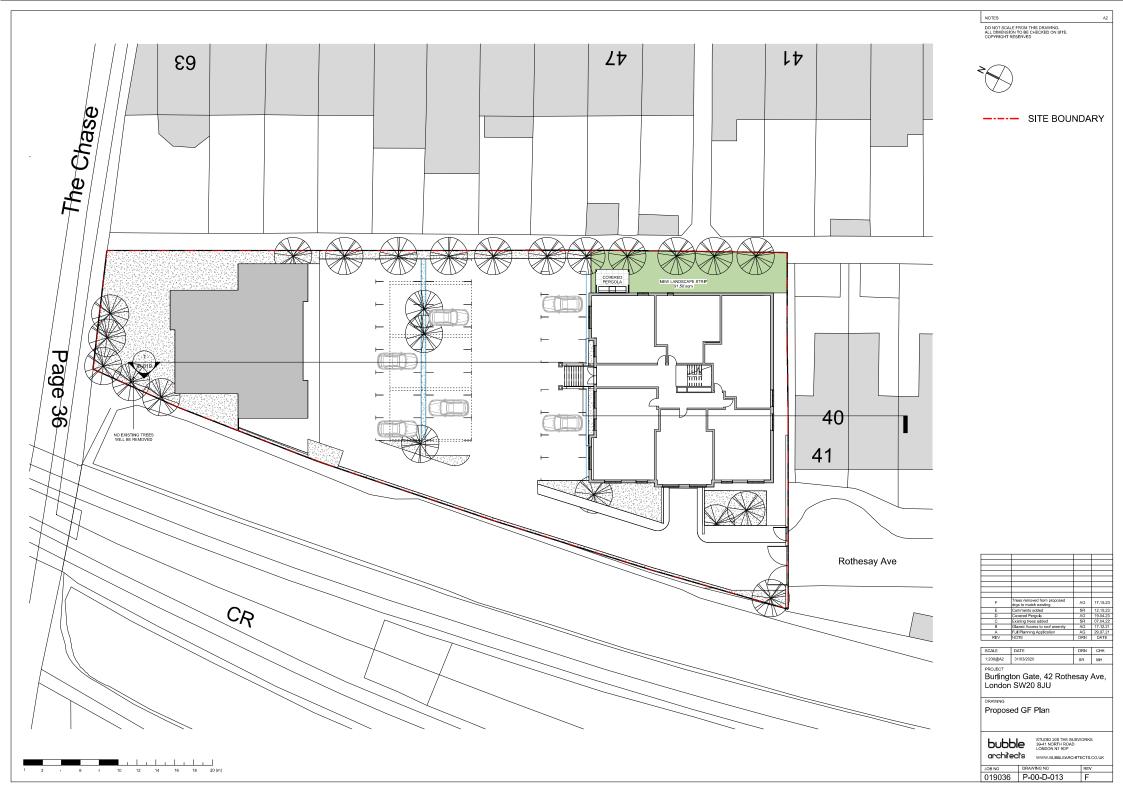


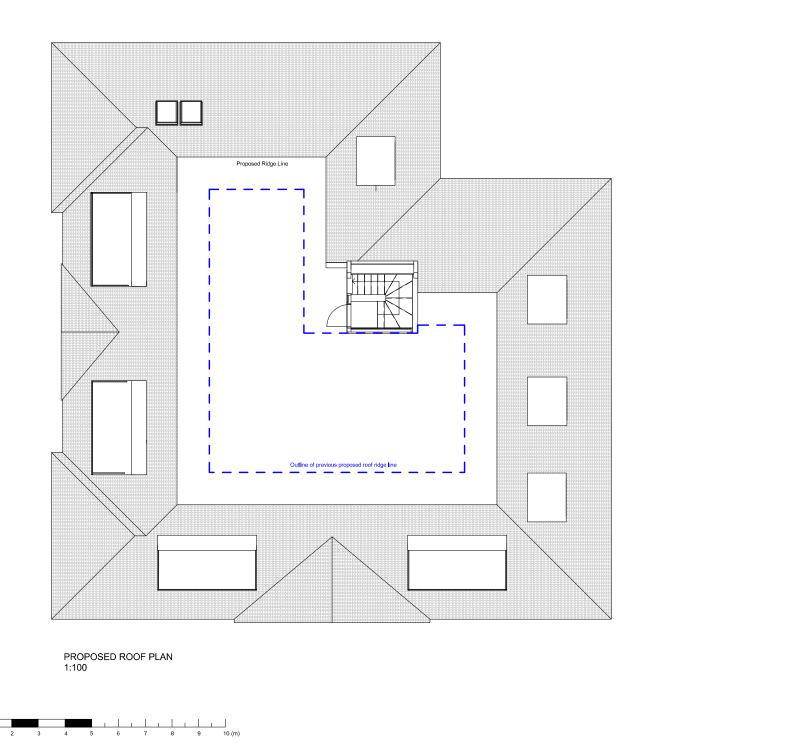


	ALL DIMENS	ALE FROM THIS DRAWING. SIONS TO BE CHECKED ON SITE. RESERVED.		
				Dr.
	////			
	J	Covered Pergola	AG	19.04.23
	Н	Revised Unit 1	AG	19.12.22
	H G	Revised Unit 1 Revised schedule of accommodation	AG SR	19.12.22 27.10.22
	Н	Revised Unit 1 Revised schedule of accommodation Roof pitch and floor area increased	AG	19.12.22 27.10.22 25.10.22
	H G F E D	Revised Unit 1 Revised schedule of accommodation Roof pitch and floor area increased Existing trees added Glazed Access to roof amenity	AG SR AG SR AG	19.12.22 27.10.22 25.10.22 07.04.22 17.12.21
	H G F E	Revised Unit 1 Revised schedule of accommodation Roof pitch and floor area increased Existing trees added Glazed Access to roof amenity Client's comments addressed	AG SR AG SR	19.12.22 27.10.22 25.10.22 07.04.22 17.12.21 13.12.21
	H G E D C B A	Revised Unit 1 Revised schedule of accommodation Roof pitch and floor area increased Existing trees added Glazed Access to roof amenity Client's comments addressed Drawings amended to survey Full Planning Application	AG SR AG SR AG SR AG AG	19.12.22 27.10.22 25.10.22 07.04.22 17.12.21 13.12.21 01.12.21 29.07.21
le-glazed window	H G F E D C B	Revised Unit 1 Revised schedule of accommodation Roof pitch and floor area increased Existing trees added Glazed Access to roof amenity Client's comments addressed Drawings amended to survey	AG SR AG SR AG SR AG	19.12.22 27.10.22 25.10.22 07.04.22 17.12.21 13.12.21 01.12.21
le-glazed window	H G E D C B A	Revised Unit 1 Revised schedule of accommodation Roof pitch and floor area increased Existing trees added Glazed Access to roof amenity Client's comments addressed Drawings amended to survey Full Planning Application	AG SR AG SR AG SR AG AG	19.12.22 27.10.22 25.10.22 07.04.22 17.12.21 13.12.21 01.12.21 29.07.21
-	H G F D C B A REV/ISSUE	Revised Unit 1 Revised schedule of accommodation Roof pitch and floor area increased Existing trees added Glazed Access to roof amenity Client's comments addressed Drawings amended to survey Full Planning Application NOTE	AG SR AG SR AG SR AG AG DRN	19.12.22 27.10.22 25.10.22 07.04.22 17.12.21 13.12.21 01.12.21 29.07.21 DATE
le-glazed window	H G F D C B A REV/ISSUE SCALE 1:200@A3	Revised Unit 1 Revised schedule of accommodation Roof pitch and floor area increased Existing trees added Glazed Access to roof amenity Client's comments addressed Drawings amended to survey Full Planning Application NOTE DATE	AG SR AG SR AG SR AG AG DRN DRN	19.12.22 27.10.22 25.10.22 07.04.22 17.12.21 13.12.21 01.12.21 29.07.21 DATE CHK
	H G F E D C B A REV/ISSUE SCALE 1:200@A3 PROJECT Burling Ave, L	Revised Unit 1 Revised schedule of accommodation Roof pitch and floor area increased Existing trees added Glazed Access to roof amenity Client's comments addressed Drawings amended to survey Full Planning Application NOTE DATE	AG SR AG SR AG AG AG DRN DRN SR	19.12.22 27.10.22 25.10.22 07.04.22 17.12.21 13.12.21 01.12.21 29.07.21 DATE CHK
de	H G F E D C B A REV/ISSUE SCALE 1:200@A3 PROJECT Burling Ave, Lu DRAWING	Revised Unit 1 Revised schedule of accommodation Roof pitch and floor area increased Existing trees added Glazed Access to roof amenity Client's comments addressed Drawings amended to survey Full Planning Application NOTE DATE 31/03/2020 gton Gate, 42 Rothe ondon SW20 8JU	AG SR AG SR AG SR AG DRN DRN SR	19.12.22 27.10.22 25.10.22 07.04.22 17.12.21 13.12.21 01.12.21 29.07.21 DATE CHK
te roof to match	H G F E D C B A REV/ISSUE SCALE 1:200@A3 PROJECT Burling Ave, L DRAWING Propos Elevati	Revised Unit 1 Revised Schedule of accommodation Roof pitch and floor area increased Existing trees added Glazed Access to roof amenity Client's comments addressed Drawings amended to survey Full Planning Application NOTE DATE 31/03/2020 gton Gate, 42 Rothe ondon SW20 8JU Seed East and North ion STUDIO 205 THE BL 39-41 NORTH ROAD LONDON N7 9DP	AG SR AG SR AG DRN DRN SR	19.12.22 27.10.22 25.10.22 07.04.22 17.12.21 13.12.21 01.12.21 29.07.21 DATE CHK MH
de roof to match amenity	H G F E D C B A REV/ISSUE SCALE 1:200@A3 PROJECT Burling Ave, L DRAWING Propos Elevati	Revised Unit 1 Revised Schedule of accommodation Roof pitch and floor area increased Existing trees added Glazed Access to roof amenity Client's comments addressed Drawings amended to survey Full Planning Application NOTE DATE 31/03/2020 gton Gate, 42 Rothe ondon SW20 8JU Sed East and North ion STUDIO 205 THE BL 39-41 NORTH ROAD LONDON N7 9DP WWW.BUBBLEARCH	AG SR AG SR AG DRN DRN SR SR	19.12.22 27.10.22 25.10.22 07.04.22 17.12.21 13.12.21 01.12.21 01.12.21 DATE CHK MH
de roof to match amenity	H G F E D C B A REV/ISSUE SCALE 1:200@A3 PROJECT Burling Ave, L DRAWING Propos Elevati	Revised Unit 1 Revised Schedule of accommodation Roof pitch and floor area increased Existing trees added Glazed Access to roof amenity Client's comments addressed Drawings amended to survey Full Planning Application NOTE DATE 31/03/2020 gton Gate, 42 Rothe ondon SW20 8JU Sed East and North ion Studio 205 THE BL 39-41 NORTH ROAD LONDON N7 9DP WWW.BUBBLEARCI DRAWING NO	AG SR AG SR AG DRN DRN SR	19.12.22 27.10.22 25.10.22 07.04.22 17.12.21 13.12.21 01.12.21 01.12.21 DATE CHK MH

NOTES







К	overlay of previous proposed roof	AG	13.10.23
J	Overlay of Existing Roof to Proposal	AG	06.10.23
J	Overlay of Existing Roof to Proposal Revised Unit 1	AG AG	06.10.23 19.12.22
J H G	Overlay of Existing Roof to Proposal Revised Unit 1 Revised schedule of accommodation	AG AG SR	06 10 23 19 12 22 27 10 22
J H G F	Overlay of Existing Roof to Proposal Revised Unit 1 Revised schedule of accommodation Roof pitch and floor area increased	AG AG SR AG	06.10.23 19.12.22 27.10.22 25.10.22
J H G F E	Overlay of Existing Roof to Proposal Revised Unit 1 Revised schedule of accommodation Roof pitch and floor area increased Roof amenity increase - 2options	AG AG SR AG AG	06.10.23 19.12.22 27.10.22 25.10.22 11.10.22
J H G F E D	Overlay of Existing Roof to Proposal Revised Unit 1 Revised schedule of accommodation Roof pitch and floor area increased Roof amenity increase - 2options Glazed Access to roof amenity	AG AG SR AG AG AG	06.10.23 19.12.22 27.10.22 25.10.22 11.10.22 17.12.21
J H G F E D C	Overfay of Existing Roof to Proposal Revised Unit 1 Revised schedule of accommodation Roof pitch and floor area increased Roof amenity increase - 2options Glazed Access to roof amenity Client's comments addressed	AG AG SR AG AG AG SR	06.10.23 19.12.22 27.10.22 25.10.22 11.10.22 17.12.21 13.12.21
J H G F E D	Overfay of Existing Roof to Proposal Revised Schedule of accommodation Roof pitch and floor area increased Roof amenity increase - 2options Glazed Access to roof amenity Ofen'ts comments addressed Drawings amended to survey	AG AG SR AG AG AG SR AG	06.10.23 19.12.22 27.10.22 25.10.22 11.10.22 17.12.21 13.12.21 01.12.21
J H G F E D C	Overfay of Existing Roof to Proposal Revised Unit 1 Revised schedule of accommodation Roof pitch and floor area increased Roof amenity increase - 2options Glazed Access to roof amenity Client's comments addressed	AG AG SR AG AG AG SR	06.10.23 19.12.22 27.10.22 25.10.22 11.10.22 17.12.21 13.12.21

SCALE	DATE	DRN	CHK
1:100@A3	31/03/2020	SR	мн
PROJECT			

Burlington Gate, 42 Rothesay Ave, London SW20 8JU

DRAWING

NOTES

DO NOT SCALE FROM THE DRAWING. ALL DIMENSION TO BE CHECKED ON SITE. COPYRIGHT RESERVED.

SITE BOUNDARY

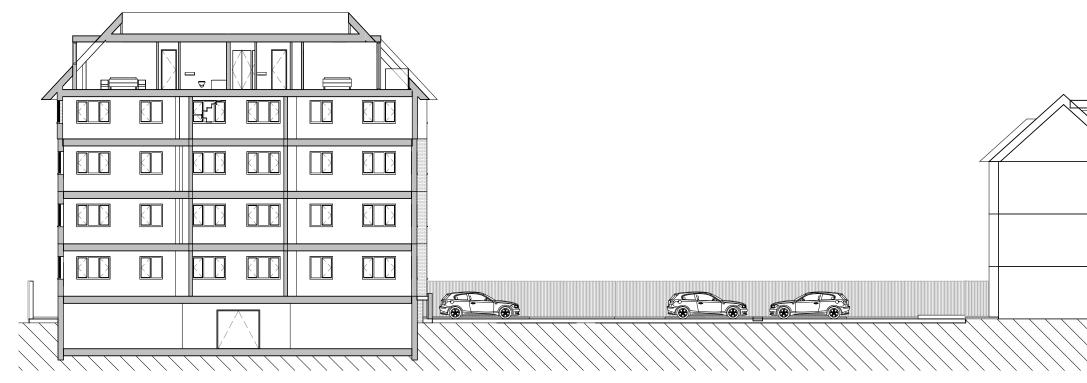
A3

Proposed Roof Plan

bubbl architec	LONDON N7 9DP	
JOB NO	DRAWING NO	REV
019036	P-R-D-016	К

Page 37

(1



25 (m)

1

15

20

10

5

(

Page 38

	ALL DIMENS	ALE FROM THIS DRAWING. SIONS TO BE CHECKED ON SITE. I RESERVED.		
	$= \bigwedge$			
\backslash		\mathbf{X}		
	G	Revised Unit 1	AG	19.12.30
	F	Revised schedule of accommodation	SR	27.10.22
	F E D	Revised schedule of accommodation Roof pitch and floor area increased Glazed Access to roof amenity	SR AG AG	27.10.22 25.10.22 17.12.21
	F E D C B	Revised schedule of accommodation Roof pitch and floor area increased Glazed Access to roof amenity Client's comments addressed Drawings amended to survey	SR AG AG SR AG	27.10.22 25.10.22 17.12.21 13.12.21 01.12.21
	F E D C	Revised schedule of accommodation Roof pitch and floor area increased Glazed Access to roof amenity Client's comments addressed	SR AG AG SR	27.10.22 25.10.22 17.12.21 13.12.21 01.12.21
	F E D C B A	Revised schedule of accommodation Roof pitch and floor area increased Glazed Access to roof amenity Client's comments addressed Drawings amended to survey Full Planning Application	SR AG AG SR AG AG	27.10.22 25.10.22 17.12.21 13.12.21 01.12.21 29.07.21
	F D C B A REV/ISSUE	Revised schedule of accommodation Roof pitch and floor area increased Glazed Access to roof amenity Client's comments addressed Drawings amended to survey Full Planning Application NOTE	SR AG SR AG AG DRN	27.10.22 25.10.22 17.12.21 13.12.21 01.12.21 29.07.21 DATE
	F E D C B A REV/ISSUE	Revised schedule of accommodation Roof pitch and floor area increased Glazed Access to roof amenity Client's comments addressed Drawings amended to survey Full Planning Application NOTE DATE	SR AG SR AG AG DRN DRN	27.10.22 25.10.22 17.12.21 13.12.21 01.12.21 29.07.21 DATE CHK
	F E D C B A REV/ISSUE SCALE 1:200@A3 PROJECT Burling	Revised schedule of accommodation Roof pitch and floor area increased Glazed Access to roof amenity Client's comments addressed Drawings amended to survey Full Planning Application NOTE DATE 31/03/2020	SR AG SR AG DRN DRN SR	27.10.22 25.10.22 17.12.21 13.12.21 01.12.21 29.07.21 DATE CHK
	F E D C B A REV/ISSUE SCALE 1:200@A3 PROJECT Burling	Revised schedule of accommodation Roof pitch and floor area increased Glazed Access to roof amenity Client's comments addressed Drawings amended to survey Full Planning Application NOTE DATE 31/03/2020	SR AG SR AG DRN DRN SR	27.10.22 25.10.22 17.12.21 13.12.21 01.12.21 29.07.21 DATE CHK
	F E D C B A REV/ISSUE SCALE 1:200@A3 PROJECT Burling Ave, L DRAWING	Revised schedule of accommodation Roof pitch and floor area increased Glazed Access to roof amenity Client's comments addressed Drawings amended to survey Full Planning Application NOTE DATE 31/03/2020	SR AG SR AG DRN DRN SR	27.10.22 25.10.22 17.12.21 13.12.21 01.12.21 29.07.21 DATE CHK
	F E D C B A REV/ISSUE SCALE 1:200@A3 PROJECT Burling Ave, L DRAWING	Revised schedule of accommodation Roof pitch and floor area increased Glazed Access to roof amenity Client's comments addressed Drawings amended to survey Full Planning Application NOTE DATE 31/03/2020 gton Gate, 42 Rothe ondon SW20 8JU	SR AG SR AG DRN DRN SR	27.10.22 25.10.22 17.12.21 13.12.21 01.12.21 29.07.21 DATE CHK
	F E D C B A REV/ISSUE SCALE 1:200@A3 PROJECT Burling Ave, L DRAWING	Revised schedule of accommodation Roof pitch and floor area increased Glazed Access to roof amenity Client's comments addressed Drawings amended to survey Full Planning Application NOTE DATE 31/03/2020 gton Gate, 42 Rothe ondon SW20 8JU	SR AG SR AG DRN DRN SR	27.10.22 25.10.22 17.12.21 13.12.21 01.12.21 29.07.21 DATE CHK
	F E D C B A REV/ISSUE SCALE 1:200@A3 PROJECT Burlinc Ave, L DRAWING Propos	Revised schedule of accommodation Roof pitch and floor area increased Glazed Access to roof amenity Client's comments addressed Drawings amended to survey Full Planning Application NOTE DATE 31/03/2020 gton Gate, 42 Rothe ondon SW20 8JU	SR AG AG SR AG DRN DRN SR SR	27.10.22 25.10.22 17.12.21 01.12.21 04.12.21 DATE CHK MH
	F E D C B A REV/ISSUE SCALE 1:200@A3 PROJECT Burling Ave, L DRAWING Propos	Revised schedule of accommodation Roof pitch and floor area increased Glazed Access to roof amenity Client's comments addressed Drawings amended to survey Full Planning Application NOTE DATE 31/03/2020 DATE 31/03/2020 DATE 31/03/2020 DATE Sed Section AA Studio 205 THE BU 39-41 NORTH ROAD LONDON N7 9DP	SR AG AG SR AG DRN DRN SR SR	CHK MH
	F E D C B A REV/ISSUE SCALE 1:200@A3 PROJECT Burling Ave, L DRAWING Propos	Revised schedule of accommodation Roof pitch and floor area increased Glazed Access to roof amenity Client's comments addressed Drawings amended to survey Full Planning Application NOTE DATE 31/03/2020 gton Gate, 42 Rothe ondon SW20 8JU sed Section AA Studio 205 THE BU 39-41 NORTH ROAD LONDON N7 9DP WWW.BUBBLEARCH	SR AG SR AG DRN DRN SR SR SSAY	27.10.22 25.10.22 17.12.21 01.12.21 0ATE CHK MH
	F E D C B A REV/ISSUE SCALE 1:200@A3 PROJECT Burling Ave, L DRAWING Propos	Revised schedule of accommodation Roof pitch and floor area increased Glazed Access to roof amenity Client's comments addressed Drawings amended to survey Full Planning Application NOTE DATE 31/03/2020 gton Gate, 42 Rothe ondon SW20 8JU sed Section AA Studio 205 THE BU 39-41 NORTH ROAD LONDON N7 9DP WWW.BUBBLEARCH	SR AG AG SR AG DRN DRN SR SR	27.10.22 25.10.22 17.12.21 17.12.21 01.12.21 29.07.21 DATE CHK MH

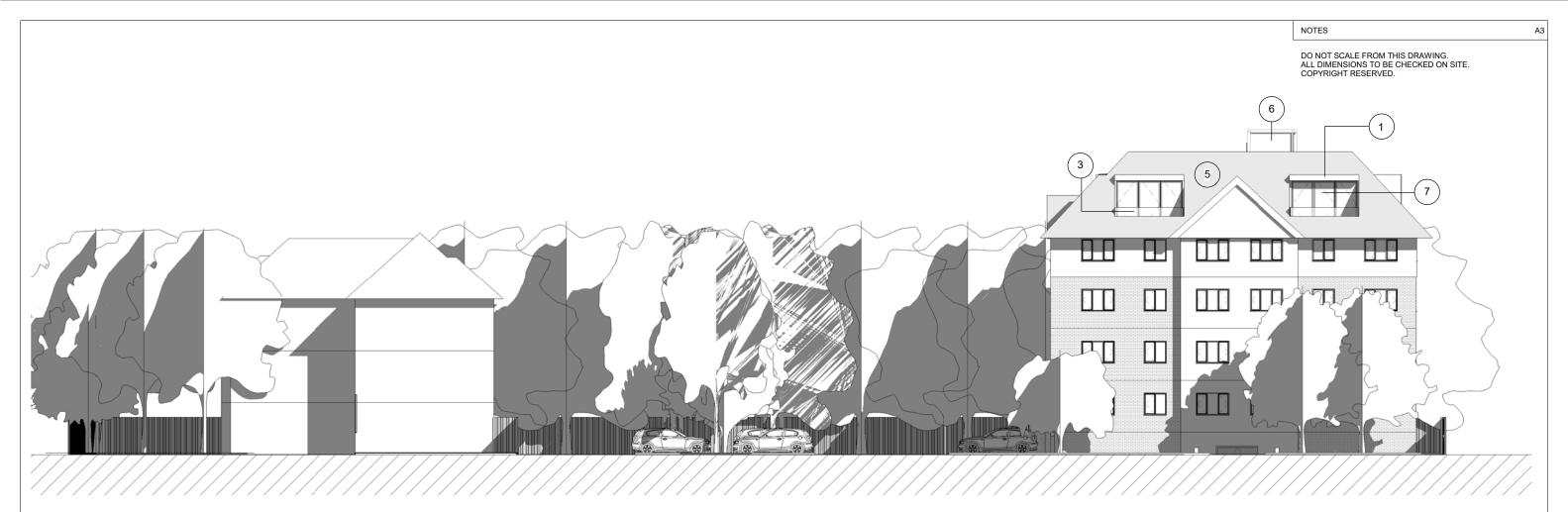
NOTES



K	Covered Pergola	AG	19.04.23
J	Revised Unit 1	AG	19.12.22
н	Revised schedule of accommodation	SR	27.10.22
G	Corner Fence updated	AG	25.10.22
F	Existing trees added	SR	07.04.22
E	Glazed Access to roof amenity	AG	17.12.21
D	Client's comments addressed	SR	13.12.21
С	Drawings amended to survey	AG	01.12.21
В	Full Planning Application	AG	29.07.21
A	Cycle shed and landscaping added	MH	23.12.20
REV/ISSUE	NOTE	DRN	DATE

SCALE	DATE	DRN	CHK
1:500@A3	31/03/2020	SR	МН

019036 P-Si-D-011 Κ





20

25 (m)

15

10

5

	F	Rooi pitch a	and floor area increased	AG	25.10.22
	E	Existing tree	es added	SR	07.04.22
	D	Glazed Acc	ess to roof amenity	AG	17.12.21
	С	Client's com	ments addressed	SR	13.12.21
	В	Drawings a	mended to survey	AG	01.12.21
	А	Full Plannin	g Application	AG	29.07.21
e-glazed window	REV/ISSUE	NOTE		DRN	DATE
S-glazed window					
	SCALE	DATE		DRN	СНК
e	1:200@A3	31/03/202	0	SR	МН
	PROJECT				
			ate, 42 Rothe	esay	
existing	DRAWING		SW20 8JU		
	DRAWING	ed So	uth and Wes	st	
amenity	DRAWING Propos Elevati	ed So on	uth and Wes		
amenity	DRAWING Propos	ed So on	STUDIO 205 THE BL 39-41 NORTH ROAD	JSWORK	S
existing amenity e-glazed door	DRAWING Propos Elevati	ed So on	uth and Wes	JSWORK	
amenity	DRAWING Propos Elevati	ed So on ble ects	STUDIO 205 THE BL 39-41 NORTH ROAD LONDON N7 9DP	JSWORK	.CO.UK

Revised schedule of accommodation

G

SR 27.10.22

- 40.00

...